

June 21, 2021

Via email: jkarcher@co.whatcom.wa.us

Jim Karcher, County Engineer Whatcom County Public Works 5280 Northwest Drive Bellingham, WA 98226

Subject: Temporary Closure and Signage at Gulf Road South of Henry Road

Dear Mr. Karcher,

Pacific International Holdings, LLC ("PIH") owns 1097-acres of uplands and 14-acres of tidelands within the Cherry Point Industrial District in Whatcom County, Washington State (the "Property"). The Property is adjacent to the BP Cherry Point Refinery, Cherry Point Industrial Park and ALCOA Intalco Works properties. We have seen an increase in illegal activities, including illegal dumping, abandoned vehicles, alcohol and drug use, the discharging of firearms, unauthorized fires, destruction of private property, and trespass along Whatcom County ("County") rights-of-way and onto private property. These illegal activities are a public health, safety and security concern specifically along the section of Gulf Road just south of the intersection with Henry Road. Unfortunately, current efforts by law enforcement, private security and adjacent property owners to stop the misconduct have been ineffective

Accordingly, PIH is requesting County Public Works recommend to Whatcom County Council Public Works & Health Committee an ordinance to temporarily close this section of County right-of-way found in **Exhibit A** and **Exhibit B**. The closure would address public health, safety, and security concerns, control unauthorized uses of private land and limit potential liability from public activities occurring from, and on the County right-of-way.

PIH is proposing a two-tiered approach which has been successful in curtailing illegal activities at Cherry Point in the past. First, we would like to continue our efforts to educate the public by installing accurate signage making clear that property not directly on the County right-of-way is private and closed to the public. And second, we would like to put in place a temporary closure ordinance such as ORD.#2001-53 and ORD.#2002-001. These ordinances temporarily closed Aldergrove Road, Gulf Road, Lonseth Road and Henry Road due to frequent trespassing and illegal dumping activity; both ordinances are attached to this letter. We request a similar ordinance temporarily closing the southern section of Gulf Road from the corner of Henry Road adjacent to the currently installed gate at Henry Road as depicted in **Exhibit B**. PIH will have the responsibility for constructing gates, coordinating access for emergency vehicles, authorized personnel and affected adjacent property owners, and for removing the gates at the end of the closure.

Regarding signage, PIH requests the County post signs that accurately describes their right-ofway at Gulf Road. This can be seen throughout the County as a means of notifying the public of what is expected. Signage should state, for example: (a) "End of County Right of Way, No



Outlet" (b) "No Public Access", (c) "No Beach Fires Permitted"; and (d) Day Use Permitted on Whatcom County Right-of-Way Only." These signs are necessary to curb illegal and dangerous activities that are currently being facilitated by the County's right-of-way at Gulf Road.

We believe there is support for a temporary closure ordinance and accurate signage providing clarity at Gulf Road from Whatcom County Sheriff's Office, Whatcom County Fire District #7, and adjacent landowners. The closure could still allow for pedestrian access on the County right-of-way but eliminate the vehicular access stemming illegal activity at Gulf Road. It also would help alleviate the immediate need for the County to repair the washed-out section of Gulf Road that is causing encroachment from public vehicular use onto PIH's property.

PIH has had a standing no trespass letter filed with Whatcom County Sheriff's Office. But neither the Whatcom County Sheriff's Office nor Whatcom County Fire District #7 have the resources to dedicate patrol officers to monitor the illegal activities on an ongoing basis or respond to fires left burning on the County right-of-way and private property in this area. The unfettered public access may create liability for both the County and PIH as landowners. As private landowners, we owe no duty to trespassers except to refrain from causing willful or wanton injury. Nonetheless, we do not want to see accidents or illegal activities at Gulf Road, and we want to stop destruction of private property and impacts to the environment caused by the illegal activities.

Please find enclosed the following documents to facilitate your consideration of PIH's request for temporary closure of Gulf Road:

- Exhibit A: Legal Description
- Exhibit B: Maps and Exhibits
- Exhibit C: Proposed Draft Ordinance
- Exhibit D: Existing Ordinances: Whatcom County Ordinance No 2001-053, Whatcom County Ordinance No 2002-001
- Exhibit E: Pacific International Holdings letter to WCSO

We sincerely appreciate County Public Works working with us to resolve the health, safety, security and trespassing issues at Gulf Road.

Sincerely,

) pip Sahlin

Skip Sahlin Vice President, Project Development

Enclosures



Exhibit A: Legal Description

GULF ROAD CLOSURE LEGAL DESCRIPTION

THAT PORTION OF THE GULF ROAD (COUNTY ROAD NO. 340) RIGHT OF WAY SITUATED IN NORTHEAST QUARTER OF SECTION 19, TOWNSHIP 39 NORTH, RANGE 1 EAST OF W.M., LYING SOUTH OF THE SOUTH MARGIN OF HENRY ROAD RIGHT OF WAY AND WEST OF THE PORTION OF VACATED GULF ROAD PER AUDITOR'S FILE NO. 940510068.

THE NORTH/SOUTH PORTION OF GULF ROAD RIGHT OF WAY IS 50 FEET WIDE FROM HENRY ROAD TO THE INTERSECTION OF THE STRAIT OF GEORGIA.

THE WEST/EAST PORTION OF GULF ROAD RIGHT OF WAY PARALLEL WITH THE SHORE OF THE STRAIT OF GEORGIA IS 40 FEET WIDE AS ESTABLISHED BY DEED PER AUDITOR'S FILE NO 510394. CENTERLINE OF THIS 40 FOOT WIDE RIGHT OF WAY WAS ESTABLISHED BY ASBUILT LOCATION OF EXISTING ROADWAY.

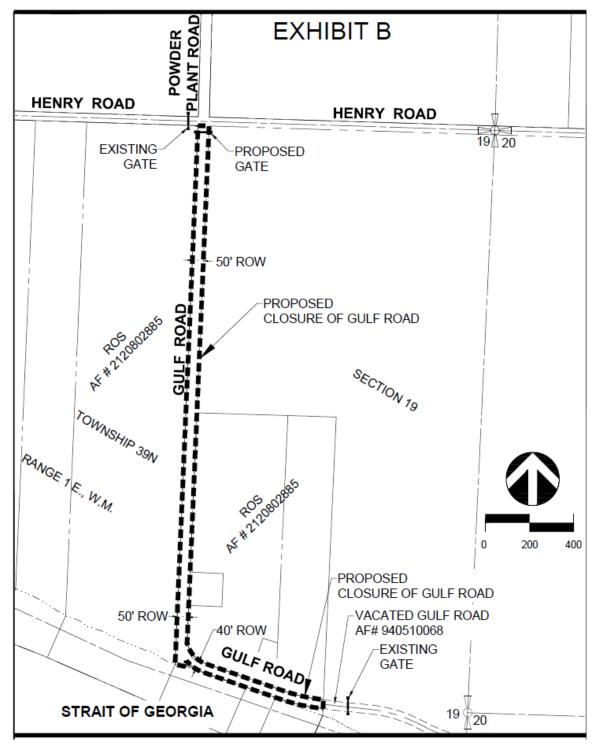
CONTAINING 148,742 SQUARE FEET (3.4 ACRES)-MORE OR LESS.

SITUATE IN WHATCOM COUNTY, WASHINGTON.

SEE ATTACHED EXHIBIT "B"



Exhibit B: Maps and Exhibits





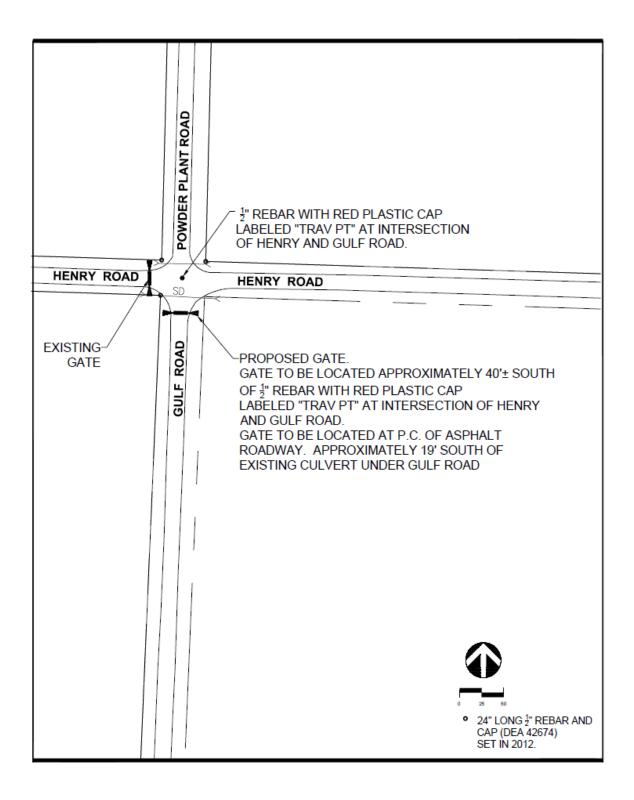




Exhibit C: Proposed Draft Ordinance

<Remaining page is blank>

SPONSORED BY: _____

PROPOSED BY: Public Works

INTRODUCTION DATE: _____

ORDINANCE NO.

ORDERING THE TEMPORARY CLOSURE OF GULF ROAD SOUTH OF HENRY ROAD

WHEREAS, the Whatcom County Council has been requested by Pacific International Holdings to close a portion of Gulf Road south of Henry Road (a "County right-of-way"), as depicted and described on attached Exhibits A and B, for public health, safety, security, and liability reasons; and

WHEREAS, the closure is requested due to pervasive dumping, abandoned vehicles, alcohol and drug use, the discharging of firearms, unauthorized fires, destruction of private property and trespass (hereinafter, "illegal activities"), having taken place along that portion of County's right-of-way and on adjoining vacant private properties for many years; and

WHEREAS, the increased frequency of illegal activities on the County's right of way and on the adjoining vacant private properties create significant threats to public health, safety, environmental damage and liability on both the County right-of-way and adjoining properties; and

WHEREAS, the Whatcom County Sheriff's Office has dispatched Sheriff's Deputies to the area on numerous occasions over the years at taxpayers' expense to respond to the illegal activities and has indicated support for a closure to conserve Sherriff's Office resources; and

WHEREAS, Whatcom County Fire District #7 has been forced to utilize public resources to respond to fires set on both the County right-of-way and by trespassers on private adjoining properties; and

WHEREAS, the affected adjacent property owners have indicated support for the closure; and

WHEREAS, law enforcement, private security and adjacent property owners efforts to stop the illegal activities have been ineffective; and

WHEREAS, the County right-of-way dead ends and there are no residential structures along the County right-of-way, and

WHEREAS, the closure of a portion of the County's right-of-way will not eliminate pedestrian public access to the County right-of-way, but will restrict vehicular traffic to emergency vehicles and authorized personnel; and

WHEREAS, Whatcom County Public Works will install accurate signage notifying the public that the property not directly on the County right-of-way is private and closed to the public; and

WHEREAS, Pacific International Holdings shall bear the responsibility for constructing gates, coordinating access for emergency vehicles, authorized personnel and affected adjacent property owners, and for removing the gates at the end of the closure; and

WHEREAS, Whatcom County shall bear the responsibility for maintaining the County's infrastructure, namely Gulf Road, any easements and appurtenant structures within the County rightof-way, in the current surveyed position and condition or better throughout the period of the closure, and Pacific International Holdings shall ensure the County has access to that portion of Gulf Road subject to the closure to do any required maintenance or repair; and

WHEREAS, nothing herein shall be construed to obviate or limit the right of Pacific International Holdings at a future date to petition for vacation under RCW 36.87.130 of the portion of Gulf Road subject to this Ordinance; and

WHEREAS, the County Council held a public hearing on the proposed closure on ______, 2021, and is authorized to close the road according to the provisions of RCW 36.32.120.

NOW THEREFORE BE IT ORDAINED by the Whatcom County Council that the Public Works Department of Whatcom County is hereby directed, subject to further consideration for reestablishing access for adjoining property owners, to close a portion of Gulf Road south of Henry Road.

ADOPTED this _____ day of _____, 2021.

ATTEST:

WHATCOM COUNTY, WASHINGTON

WHATCOM COUNTY COUNCIL

Council Clerk

APPROVED AS TO FORM:

Council Chair

() Approved () Denied

County Executive Date: _____

Civil Deputy Prosecutor

EXHIBIT "A"

GULF ROAD CLOSURE LEGAL DESCRIPTION

THAT PORTION OF THE GULF ROAD (COUNTY ROAD NO. 340) RIGHT OF WAY SITUATED IN NORTHEAST QUARTER OF SECTION 19, TOWNSHIP 39 NORTH, RANGE 1 EAST OF W.M., LYING SOUTH OF THE SOUTH MARGIN OF HENRY ROAD RIGHT OF WAY AND WEST OF THE PORTION OF VACATED GULF ROAD PER AUDITOR'S FILE NO. 940510068.

THE NORTH/SOUTH PORTION OF GULF ROAD RIGHT OF WAY IS 50 FEET WIDE FROM HENRY ROAD TO THE INTERSECTION OF THE STRAIT OF GEORGIA.

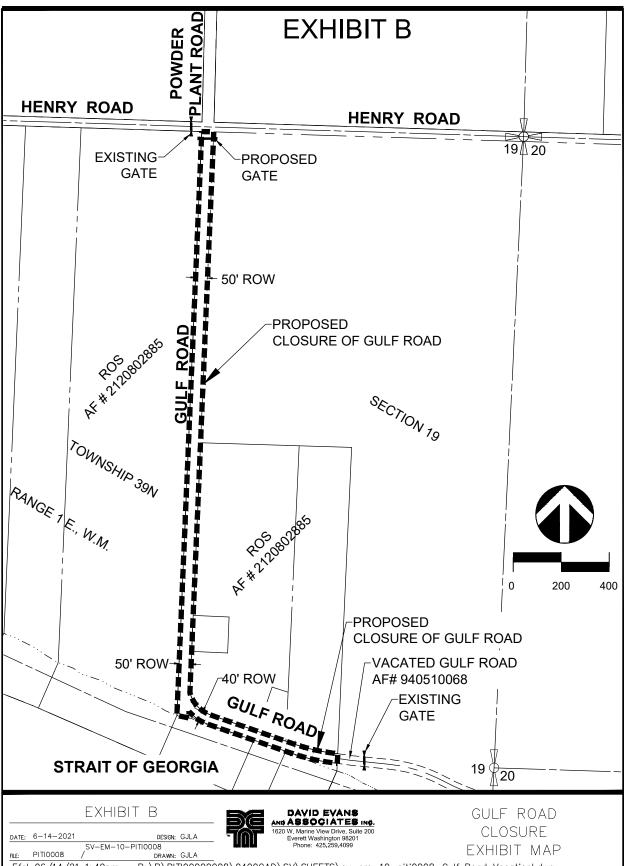
THE WEST/EAST PORTION OF GULF ROAD RIGHT OF WAY PARALLEL WITH THE SHORE OF THE STRAIT OF GEORGIA IS 40 FEET WIDE AS ESTABLISHED BY DEED PER AUDITOR'S FILE NO 510394. CENTERLINE OF THIS 40 FOOT WIDE RIGHT OF WAY WAS ESTABLISHED BY ASBUILT LOCATION OF EXISTING ROADWAY.

CONTAINING 148,742 SQUARE FEET (3.4 ACRES)-MORE OR LESS.

SITUATE IN WHATCOM COUNTY, WASHINGTON.

SEE ATTACHED EXHIBIT "B"

EXHIBIT "B"



Efgl 06/14/21 1:49pm - P:\P\PITI0000008\0400CAD\SV\SHEETS\sv-em-10-piti0008-Gulf Road Vacationl.dwg

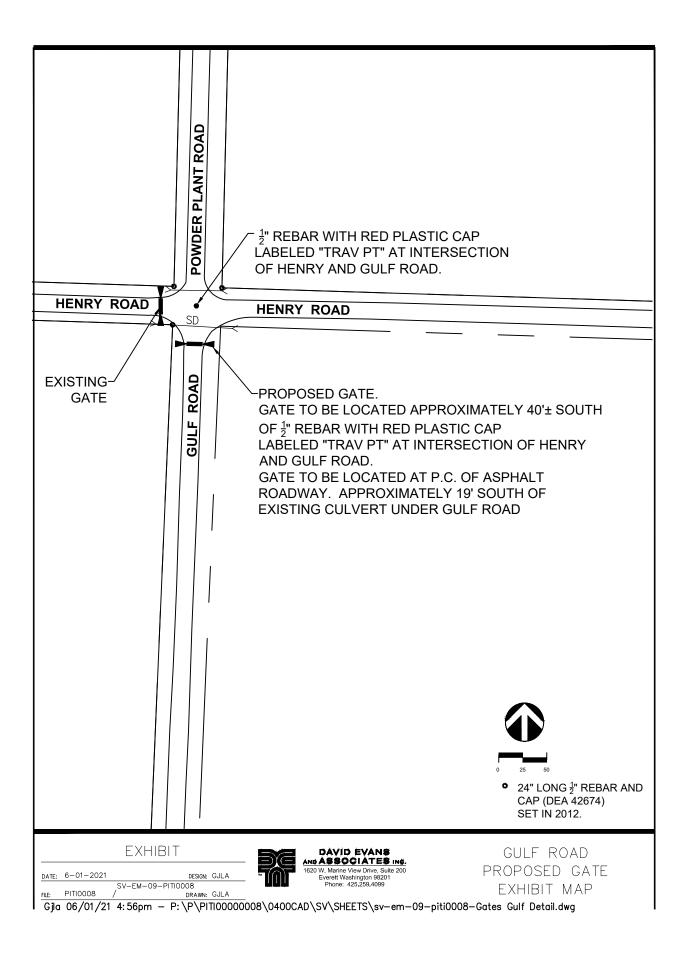




Exhibit D: Existing Ordinances: Whatcom County Ordinance No 2001-053, Whatcom County Ordinance No 2002-001

<Remaining page is blank>

WHATCOM COUNTY COUNCIL AGENDA BILL

2001-329

NO.

CLEARANCES	Initial	Date	Date Received in Council Office	Agenda Date	Assigned to:			
Originator: Bruce Mills	BGM	9-27		10-9-01	Public Works Committee / Introduction			
Division Head:	BGM	9-27	RECEIVE	10-23-01	Hearing			
Bruce Mills Dept. Head:				2				
Dept. Head:	Jm P	1/28/0	OCT 0 2 2001	11/13/01	PW + COUNCIL			
Prosecutor		4/28/01	001 02 2001					
Purchasing/Budget:	Das)	10/02/01	WHATCOM COUNTY					
Executive:	DR	10-1-1	COUNCIL					
SUBJECT:	1/12 1/	1000						
Discussion of Proposed Clo	osure of l	Henry	Road and Lonseth Road, We	est of Powder	Plant Road			
ATTACHMENTS:	(a) ()							
1. Memo to County Execu	tive and	Cound	zil					
2. Letter from BP								
3. Map								
4. Proposed Ordinance								
Related County Contract #:			Should Clerk schedule a hearing	g: NO/_/ YE	ES /_x_/ Requested Date: 10/23/01			
SUMMARY STATEMENT	2				Ordinance & Resolution Distribution Request			
				To keep down our copying costs, indicate only those who <u>must</u> receive a copy after Council action. List names to the right.				
Whatcom County has been	requeste	d by E	SP Cherry Point Refinery to		ADS Facilities Management			
close Henry Road and Lons	eth Road	d, west	t of Powder Plant Road.	ADS Finance				
The closure is requested bec	cause of	freque	ent illegal dumping, trespass	ADS Human Res	ources			
and shooting activities.				ADS Info Service	\$			
				Assessor				
				Auditor				
				Cooperative Exter	nsion			
				District Court				
				Executive				
				Health				
RECOMMENDED ACTIO	DN:			Hearing Examine	27			
Request that the proposed o		e be in	troduced to the County	Jail				
Council for consideration a			3	Juvenile				
	1			Parks				
				Planning				
COUNCIL ACTION TAKE	EN:			Prosecutor				
: 2001 - 329 10/9/200		Public Works	Bruce Mills					
10/23/20		Contraction of the second second	Public Works Committee and	Sheriff				
Council 11/13/20		hed and	adopted 6-1, Hoag opposed, Ord.	Superior Court				
#2001-0		Treasurer						
Othe								
				Other				
Relat			_		or Resolution Number			

SPONSORED BY: Consent

PROPOSED BY: Public Works

INTRODUCTION DATE: October 9, 2001

		INTRODUCTION DATE. OCOULT, 2001
1	ORDINANCE	NO. <u>2001-053</u>
2 3	· 그는 것은 이번에 가지 않는 것이 있는 것이 있는 것이 가지 않는 것이 있는 것	ENRY ROAD AND LONSETH ROAD WDER PLANT ROAD
4 5 6	WHEREAS, the Whatcom County Courclose Henry Road and Lonseth Road, each west	ncil has been requested by BP Cherry Point Refinery to of Powder Plant Road, and
7 8 9 10		ecause illegal dumping has taken place in that area for re been ineffective, and because of frequent trespass and operty and
10 11 12 13		bads with no residential structures along them, and
14 15 16	WHEREAS, the County Council held a 2001, and is authorized to close the road according	a public hearing on the proposed closure on October 23, ing to the provisions of RCW 36.32.120.
17 18 19 20	Works Department of Whatcom County is he	INED by the Whatcom County Council that the Public ereby directed, subject to further consideration for reners, to close Henry Road and Lonseth Road, west of
21 22 23 24		wo parking spaces will be provided by BP Cherry Point est of Powder Plant Road, along with a sign designating Henry Road.
25 26	ADOPTED this 13th day of November,	2001.
27 28 29 30 31 32 33	ATTEST: Dana Brown-Davis, Council Clerk	WHATCOM COUNTY COUNCIL WHATCOM COUNTY, WASHINGTON L. Ward Nelson, Council Chair
34 35 36 37 38 39	APPROVED AS TO FORM:	() Approved () Denied Pete Kremen, County Executive Date: /2-//-0/

Page 1

WHATCOM COUNTY DEPARTMENT OF PUBLIC WORKS

DIVISION OF ENGINEERING

Jeffrey M. Monsen, P.E. - Director

Bruce G. Mills, P.E. - County Road Engineer

5280 Northwest Drive, Suite C Bellingham, WA 98226

MEMO TO:	Pete Kremen, County Executive and County Council Public Works & Capital Projects Committe	R Members IVED
FROM:	Bruce Mills, County Road Engineer Brown	SEP 2 8 2001
DATE:	September 27, 2001	PETE KREMEN
SUBJECT:	Possible Closure of Henry Road and Lonseth Road, West of Powder Plant Road	COUNTY EXECUTIVE

Background:

Whatcom County received a request from BP Cherry Point Refinery to close Henry Road and Lonseth Road, just west of Powder Plant Road. BP supplied the County with a copy of over 100 incident reports of security issues they have dealt with on these two dead-end unoccupied roads in the past 15 years. These incidents involve frequent illegal dumping of trash, trespass, destruction of property, and illegal shooting activities, which endanger BP workers and other neighbors.

Whatcom County Public Works has spent significant time and resources in frequently collecting and disposing of dumped materials, and the Sheriff's department has logged many calls in response to these two dead-end roads.

Recently BP completed purchase agreements to obtain ownership of all land that adjoins these two sections of road, which have no residential structures along them. BP is anxious to close these roads at this time, as a security measure, and they are willing to install locking gates, at their own expense, and to provide keys to applicable County personnel.

Information:

Letter from BP Cherry Point Refinery Map of affected area

Requested Action:

The Public Works Department recommends the closure of these two sections of road. We request that the County Council review, introduce and adopt the proposed ordinance to close Henry Road and Lonseth Road, west of Powder Plant Road.

Should you have questions, please contact me.

Thank you.

cc: Jeff Monsen

bgm\



BP Cherry Point Refinery 4519 Grandview Road Blaine, WA 98230

August 6, 2001

Honorable Pete Kremen County Executive Whatcom County 311 Grand Avenue Bellingham, WA 98225

Re: Cherry Point Road Closures

Dear Pete:

We would appreciate your help in resolving an issue that concerns BP and the employees of the Cherry Point Refinery. We own property adjacent to the ends of the Henry and Lonseth roads on the west side of the Gulf road. These roads have chronically suffered from undesirable activities including the illegal dumping of garbage, vandalizing of vehicles, damage from campfires, and shootings heard over the Cherry Point dock.

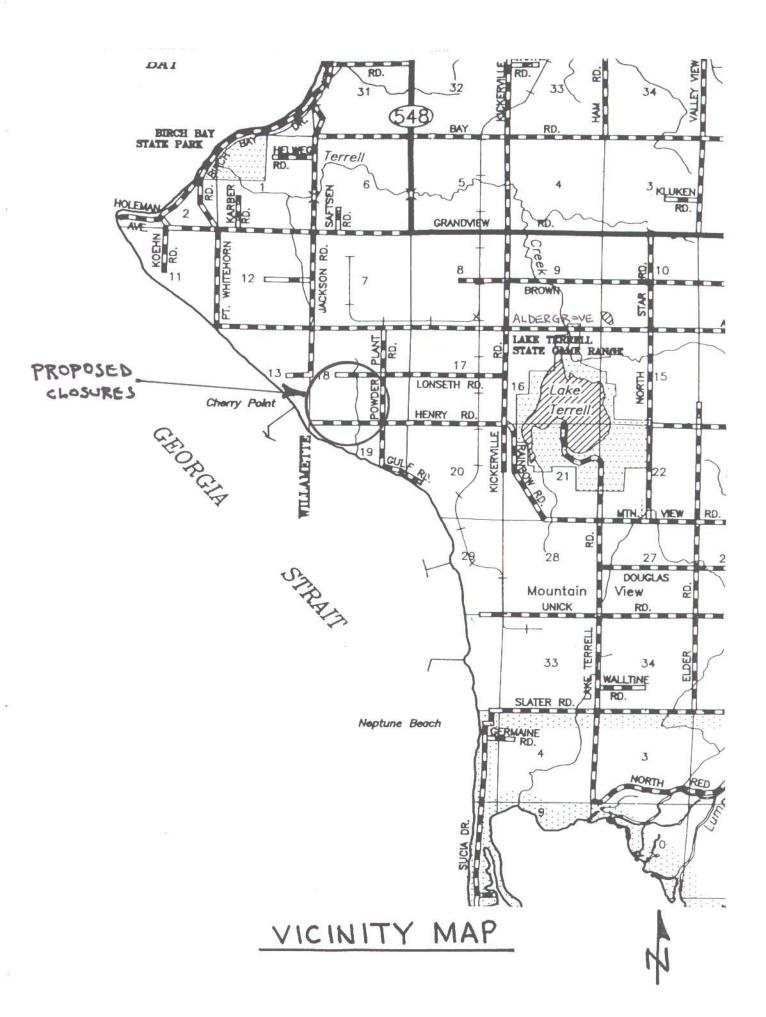
Over the past 16 years, our refinery security personnel have logged a list of over 100 incidents notable enough to be recorded at these sites. However, the frequency and severity of these incidents are becoming more of a problem. The latest and most dangerous of these was the destruction of a tree, which was shattered by shots from a high-powered rifle. These shots were heard overhead by Cherry Point employees working on our dock facility, who in fear of becoming injured, found safety inside. While we don't believe that the shots were aimed at our people, we are concerned that it could happen again with a different outcome.

This situation could be avoided in the future by blocking the access to the Gulf and Henry roads. Property owners that require access to the road could be issued keys to a lock on the gate. This would not affect any shoreline access in the area.

BP Cherry Point Refinery values its employees and our safety record. We would sincerely appreciate the county's help on this matter.

Respectfully,

Scott Walker External and Governmental Affairs



WHATCOM COUNTY COUNCIL AGENDA BILL

NO.	2001-442
110.	2001-442

CLEARANCES	Initial Date	Date Received in Council Office	Agenda Date	Antipued to a
Originator: Bruce Mills	BGM 12-10	Contraction of the contract of the	12-11-01	Assigned to: Introduction
Division Head:	BGM 12-10	_	1-15-02	Hearing
Bruce Mills Dept. Head:			1-13-02	meanig
	Jn 12/10/	2		
Prosecutor	IL 12/10/0	7		
Purchasing/Budget:	ey .			
Executive:	0.1			
SUBJECT:	PK 12-11-	a/		
	Closure of Portion	ons of Aldergrove Road and (Gulf Road	
ATTACHMENTS:				
1. Memo to County Exe	ecutive and Cour	cil		
2. Letters from BP and				
3. Maps of affected area	a			
4. Proposed Ordinance				
		1		
Related County Contract #:		Should Clerk schedule a hearing	g: NO/_/ YE	<i>CS</i> /_ <i>x_</i> / <i>Requested Date: 1/15/02</i>
SUMMARY STATEME Whatcom County has be	- C C	3P Cherry Point Refinery to	To keep down our	e & Resolution Distribution Request copying costs, indicate only those who <u>must</u> er Council action. List names to the right, anagement
close portions of Alderga	ove Road and G	ulf Road. The closure is	ADS Finance	
requested for security pu	rposes to limit ve	chicular traffic from	ADS Human Res	DUrces
accessing potentially vul	nerable refinery	facilities.	ADS Info Service	5
			Assessor	
			Auditor	
			Cooperative Exter	ision
			District Court	
			Executive	
			Health	
RECOMMENDED ACT			Hearing Examine	r
Request that the propose		troduced to the County	Jail	
Council for consideration	and adoption.		Juvenile	
			Parks	
			Planning	
2001 - 442 12/11/200			Prosecutor	
1/15/2002:	Adopted 7-0, Ord. #2	002-001	Public Works	Bruce Mills
			Sheriff	
			Superior Court	
			Treasurer	
			Other	
Relai			Ordinance of	r Resolution Number
GENDA BILL-doc			(this item):	ORD.# 2002-001

SPONSORED BY: Pete Kremen, County Executive, and Ward Nelson, County Council Chair PROPOSED BY: Public Works INTRODUCTION DATE: 12/11/01 ORDINANCE NO. 2002-001 ORDERING THE CLOSURE OF ALDERGROVE ROAD, FROM JACKSON ROAD TO 0.3 MILES EAST OF GULF ROAD, AND GULF ROAD (AKA POWDER PLANT ROAD), FROM LONSETH ROAD TO ALDERGROVE ROAD WHEREAS, the Whatcom County Council has been requested by BP Cherry Point Refinery to close a portion of Aldergrove Road, from Jackson Road to 0.3 miles east of Gulf Road, AND a portion of Gulf Road (aka Powder Plant Road), from Lonseth Road to Aldergrove

12 WHEREAS, the closure is requested for security reasons to limit vehicular traffic from 13 accessing potentially vulnerable refinery facilities, and 14

WHEREAS, the closure of these portions of roads will not eliminate public access to 15 other destinations in this area, and there are no residential structures along said road portions, 16 and 18

WHEREAS, BP Cherry Point Refinery will accept responsibility to maintain said 19 portions of roads during the length of closure, and to construct gates, a guard station and proper 20 turnarounds, along with removal of said facilities at the end of said closure, and 21 22

WHEREAS, the County Council held a public hearing on the proposed closure on 23 January 15, 2002, and is authorized to close the roads according to the provisions of RCW 24 25 36.32.120. 26

27 NOW, THEREFORE, BE IT ORDAINED by the Whatcom County Council that the Public Works Department of Whatcom County is hereby directed, subject to further 28 consideration for re-establishing access for adjoining property owners and the public, to close 29 Aldergrove Road, from Jackson Road to 0.3 miles east of Gulf Road, AND a portion of Gulf 30 Road (aka Powder Plant Road), from Lonseth Road to Aldergrove, to vehicular traffic. 31 32

- BE IT FURTHER ORDAINED that as a condition of closure, BP Cherry Point Refinery 33 will install proper signs and gates approved by Whatcom County Public Works at each closure 34 location allowing pedestrian and non-motor vehicle access along said portions of closed roads. 35
- 36 37

1

2

3

4

5

6 7

8

9 10

11

17

Road, and

ADOPTED this 15th day of January, 2002.

2 3 4 ATTEST: 5 6 7 8

1

9

10

11 12

13

14

15

Dana Brown-Davis, Council Clerk

APPROVED AS TO FORM:

Civil Deputy Prosecutor

WHATCOM COUNTY COUNCIL WHATCOM COUNTY, WASHINGTON

L. Worked No 1500; Council Chair

(*) Approved () Denied

ever

Pete Kremen, County Executive Date: 1-23-02

WHATCOM COUNTY DEPARTMENT OF PUBLIC WORKS

DIVISION OF ENGINEERING

Jeffrey M. Monsen, P.E. - Director

Bruce G. Mills, P.E. - County Road Engineer

5280 Northwest Drive, Suite C Bellingham, WA 98226

MEMO TO:	Pete Kremen, County Executive and County Council Members	RECEIVED
FROM:	Bruce Mills, County Road Engineer Bruce	DEC 1 1 2001
DATE:	December 10, 2001	PETE KREMEN COUNTY EXECUTIVE
SUBJECT:	Possible Closure of Portions of Aldergrove Roa	d and Gulf Road

Background:

Whatcom County received a request from BP Cherry Point Refinery to close a portion of Aldergrove Road, from Jackson Road to 0.3 miles east of Gulf Road, AND a portion of Gulf Road (aka Powder Plant Road), from Lonseth Road to Aldergrove.

BP Cherry Point feels strongly that the closure is necessary for security reasons to limit vehicular traffic from accessing potentially vulnerable refinery facilities, especially in light of recent terrorist activities and national security concerns.

Upon examination, proposed closure of these portions of roads will not eliminate public access to other destinations in this area, and there are no residential structures along said road portions. BP Cherry Point and Chevron Companies own all of the properties bordering the closure area, and both are in favor of the closure.

BP Cherry Point Refinery will accept responsibility to maintain said portions of roads during the length of closure, and to install gates, a guard station and proper turnarounds, at their expense, along with removal of said facilities at the end of said closure. They will provide keys to applicable County and emergency response personnel.

Information:

Letter from BP Cherry Point Refinery Letter from Chevron Companies Maps of affected area

Requested Action:

The Public Works Department recommends the closure of these two sections of road. We request that the County Council review, introduce and adopt the proposed ordinance to close protions of Aldergrove Road and Gulf Road.

Should you have questions, please contact me.

Thank you.

cc: Jeff Monsen

FAX NO. 13603711450

P. 02

Michael R. Abendhoff

Manager, Government & Public Affairs



BP Cherry Point Refinery 4519 Grandview Road **Building** 1 Blaine, WA 98231

Office: (360) 303-5278 Fax: (360) 371-1450 email: abendhmr@bp.com

December 10, 2001 Date:

To: Mr. Bruce Mills County Road Engineer Whatcom County Public Works Department 5280 Northwest Drive, Suite C Bellingham, WA 98226-9098

Subject: Temporary Road Closure Proposal

Dear Mr. Mills,

The recent, tragic events in New York have forced America to re-visit every aspect of personal and business security. We at BP have always had a long commitment to the safety of our people and the neighbors that border our operations.

After recent terrorist threats to the energy industry and warnings from Attorney General John Ashcroft and Homeland Security Director, Tom Ridge, BP reviewed our operations at Cherry Point. We believe there are some vulnerable points just south of our property, off Aldergrove Road. To better secure our people and our neighbors, we respectfully request the following: (see the attached map of the area)

- 1. Temporarily close and restrict motor vehicle traffic on Aldergrove from Jackson Road to a point approximately .3 mile east of Gulf Rd.
- 2. Temporarily close and restrict motor vehicle traffic on Gulf Road, between Lonseth Road and Aldergrove.

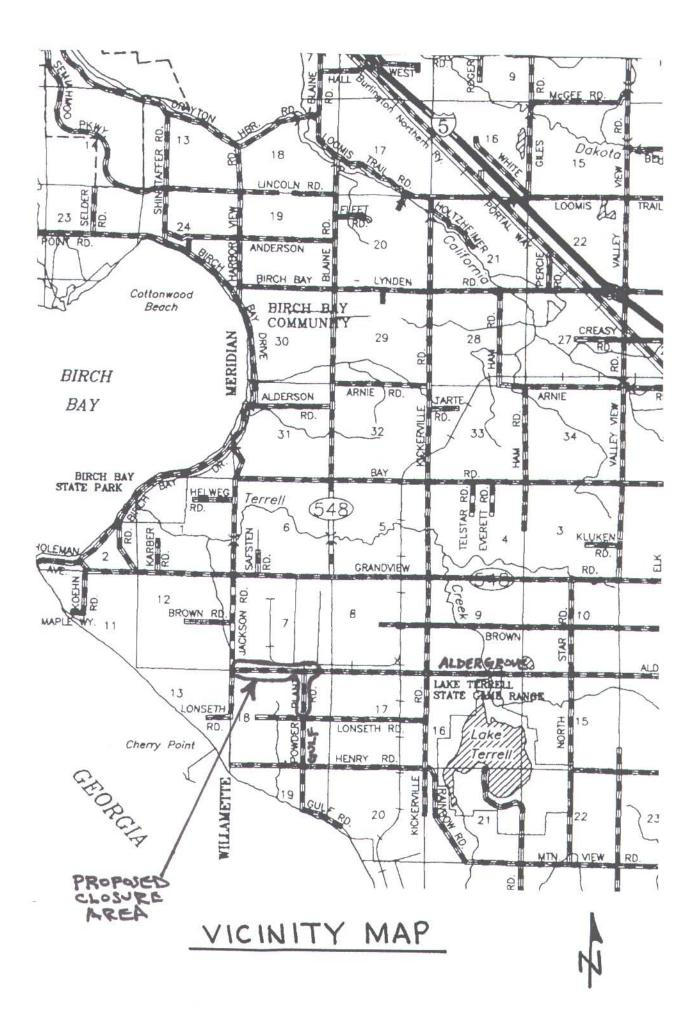
We are open to allowing foot and bicycle traffic on these roads, similar to the closure agreements reached on Henry and Lonseth Roads. In addition, BP will help maintain the roads during the closure. We will work with your office to determine an acceptable maintenance agreement.


Finally, we have full endorsement from Roger Sahlin, President of Home Port Properties. They have the long term purchase option rights on the Chevron and Puget Western lands just south of Aldergrove Road. He recognizes our security concerns and provided a letter of endorsement.

Thank you for reviewing our request and please contact me to discuss the next steps in the process.

Sincerely,

Michael Abendhoff





----Original Message-----From: Roger Sahlin [mailto:RSAHLIN@ssofa.com] Sent: Monday, December 10, 2001 8:29 AM To: 'abendhmr@bp.com' Subject: road closures

Dear Mr. Mike Abendhoff,

Please be advised that HomePort Properties has long term purchase and options agreements on Chevron and Puget Western lands to the south and adjoining your Cherry Point Refinery. We support the temporary closure of portions of Gulf and Aldergrove roads for control of unpermitted waste dumping and for security of assets. Please advise Bruce Mills and Whatcom County.

C. Roger Sahlin, President, HomePort Properties



Exhibit E: Pacific International Holdings letter to WCSO

<Remaining page is blank>



April 2, 2021 Whatcom County Sheriff's Office Attn: Station Deputy 311 Grand Avenue Bellingham, WA 98225

RE: No Trespassing Letter - Pacific International Holdings Property at Cherry Point

Dear Whatcom County Sheriff's Office ("WCSO"),

Pacific International Holdings, LLC ("PIH") owns 1097-acres of uplands and 14-acres of tidelands within the Cherry Point Industrial District in Whatcom County, Washington State (the "Property"). The Property is adjacent to the BP Cherry Point Refinery and ALCOA Intalco Works. A boundary map of the property can be found in **Exhibit A** and parcel numbers can be found in **Exhibit B.** I am writing on behalf the of the company to reaffirm our May 19, 2020 "No Trespassing" letter is still on file with WCSO. All the Property in the exhibits are privately held. There is no public access agreement to the Property.

The Property owner does not allow for trespass, cutting firewood, setting beach fires, dumping, access for ATVs, hunting or the use of firearms, alcohol or drugs on the Property.

We want to stop unauthorized uses of the Property. Areas of specific concern are at the Gulf Road beach and behind the gates at Henry Road and Lonseth Road. The Property owners do not have a cooperative hunting agreement with Washington Department of Fish & Wildlife and do not have a public access agreement to use any of the Property, including uplands, shoreline and tidelands. Whatcom County ("County") has a 40' easement across PIH's property for the Gulf Road, see **Exhibit C** and enclosed record of survey filed with the County. There is no public access granted beyond this 40' right of way. Any parking needs to be done within the County right of way. The County also has a temporary closure ordinance on Henry and Lonseth Roads. There is no public access beyond the County right of way behind those gates.

We are working to control unauthorized and illegal uses of the Property and are requesting extra patrols from WCSO to help reduce incidents of trespass. These activities pose a security risk to the neighboring property owners, their facilities, employees and a safety risk to our employees and contractors working on the site, in addition to creating damage to the Property and a liability issue. To protect the Property, we continue to replace the No Trespassing, No Parking and No Hunting signs that have been removed or damaged.

If the WCSO has questions or want to discuss security issues at Cherry Point, please don't hesitate to call me at (206) 654-3510. Thank you for your assistance.

Sincerely,

Skip Sahlin



cc: BP Cherry Point FSO Whatcom County Fire District #7

Enclosures: May 19, 2020 Whatcom County Sheriff's Office "No Trespass" Letter ALTA Record of Survey Pg. 14 Gulf Road



Exhibit A: Pacific International Holdings Parcel Map

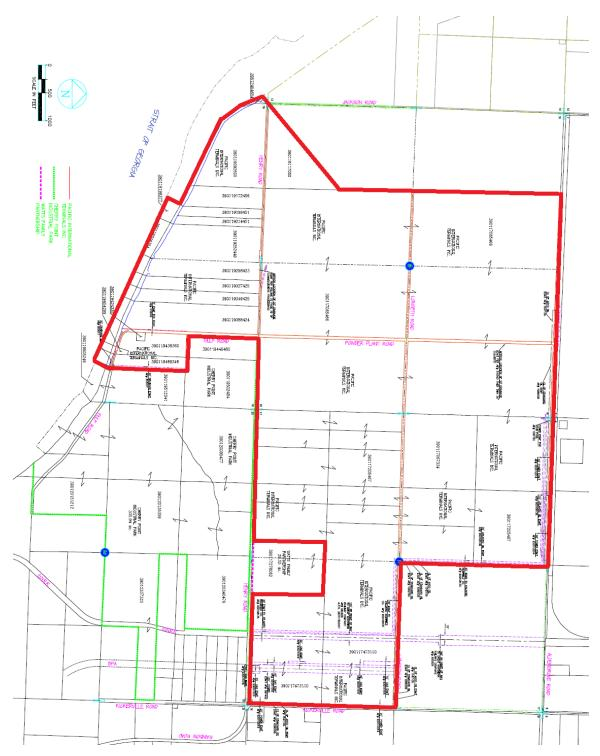




Exhibit B: Pacific International Holdings Parcels

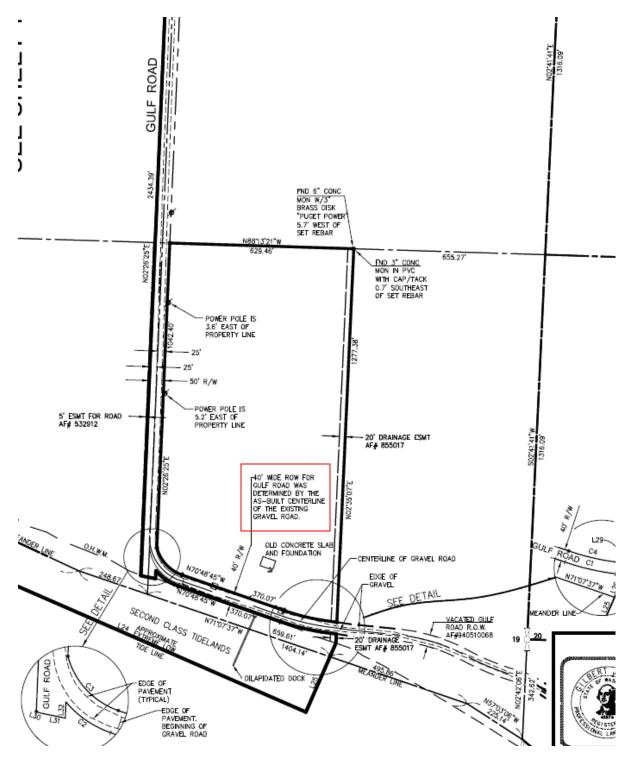
Cherry Point Property

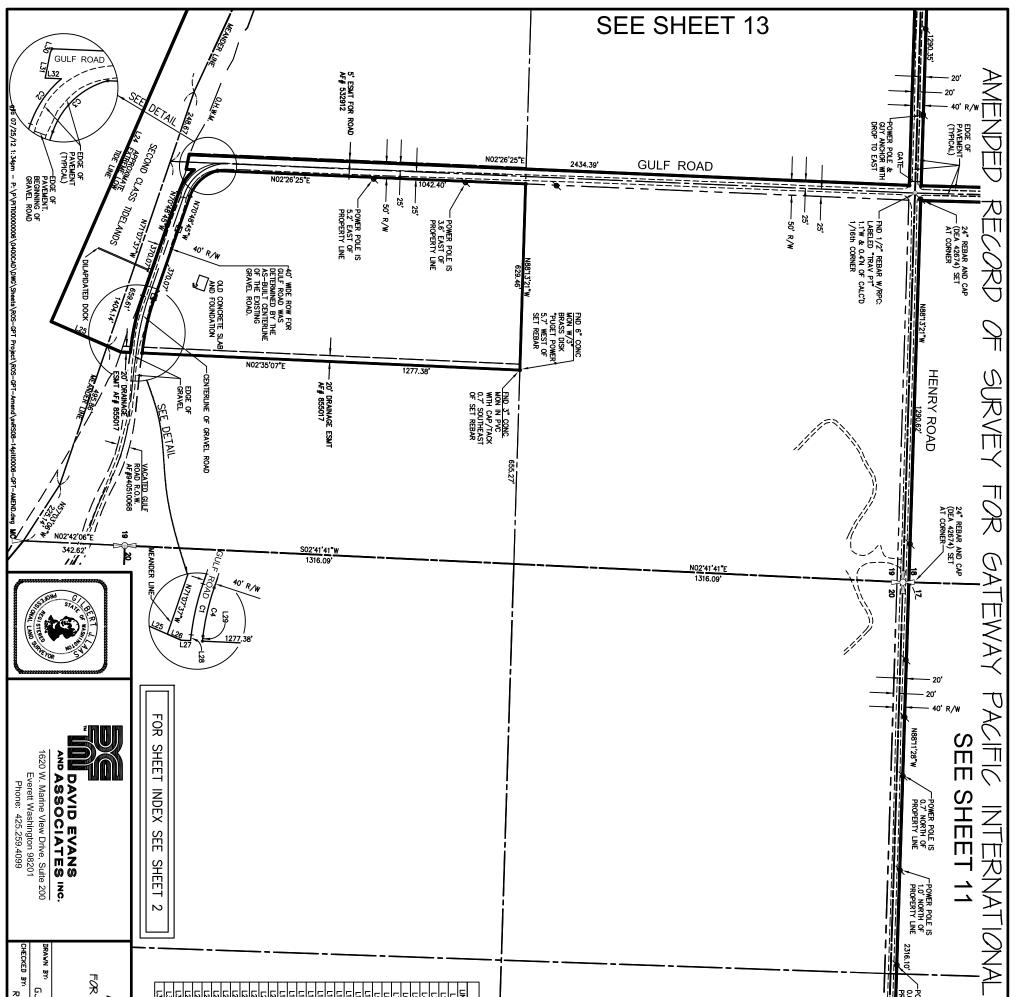
Pacific International Holdings, LLC

	Property	Parc	el		Upland	Tideland		
#	ID	Township	Х	Y	Acre	Acre	Туре	Ownership
1	87578	0390117	473	110	71.00	0.00	9130	Pacific International Holdings, LLC
2	87567	0390117	067	334	177.72	0.00	9130	Pacific International Holdings, LLC
3	87570	0390117	205	467	148.46	0.00	9130	Pacific International Holdings, LLC
4	87566	0390117	065	466	510.29	0.00	4911	Pacific International Holdings, LLC
5	87585	0390118	117	050	22.51	0.00	9130	Pacific International Holdings, LLC
6	87591	0390119	198	377	0.00	2.39	9350	Pacific International Holdings, LLC
7	87592	0390119	199	451	6.12	0.00	9130	Pacific International Holdings, LLC
8	87593	0390119	214	451	5.53	0.00	9130	Pacific International Holdings, LLC
9	87594	0390119	246	354	0.00	3.73	9350	Pacific International Holdings, LLC
10	87595	0390119	252	449	26.12	0.00	4811	Pacific International Holdings, LLC
11	87596	0390119	298	423	15.02	1.38	9130	Pacific International Holdings, LLC
12	87597	0390119	327	425	11.42	0.91	9130	Pacific International Holdings, LLC
13	87598	0390119	349	425	11.95	0.85	9130	Pacific International Holdings, LLC
14	87599	0390119	388	424	27.76	1.71	4811	Pacific International Holdings, LLC
15	87600	0390119	424	335	0.52	0.00	9130	Pacific International Holdings, LLC
16	87601	0390119	438	360	10.47	1.25	9130	Pacific International Holdings, LLC
17	87603	0390119	454	299	0.63	0.58	9110	Pacific International Holdings, LLC
18	87604	0390119	469	346	6.66	1.04	9130	Pacific International Holdings, LLC
19	87589	0390119	092	500	32.63	0.00	9130	Pacific International Holdings, LLC
20	87590	0390119	172	456	11.96	0.00	9130	Pacific International Holdings, LLC
21	112880	0395124	546	546	0.30	0.00	9130	Pacific International Holdings, LLC
		Total			1097.07	13.84		



Exhibit C: Record of Survey, Whatcom County 40' Right of Way Gulf Road





AMENDED RECORD FOR GATEWAY PACIFIC INTE PROPERTY DIN EASEMEN WHATCOM COUNTY GJLA DATE: 7-17-20 BM RCH SCALE 1*=200'	L7 S32°59 S3"E 78.15 L8 S60"18 4/2" 26.96" L11 N647251"4" 99.26" L10 N6270159"4 60.63" L11 N647251"4" 99.26" L12 N6270159"4" 78.87" L13 N647251"4" 99.26" L14 N657250"40" 152.45" L15 N6472550"4" 208.17" L16 N87084/7"4" 123.28" L17 N65735'43"W 135.48" L18 N66729'50"4 162.56" L20 N68725'25"4 116.48" L21 N86726'27"W 116.48" L21 N86729'42"4" 251.17" L23 N66729'50"E 20.91" L24 N86733'33"E 50.91" L27 N86735'25"E 20.57" L28 N8270'33"W 16.78" L30 N683'3'41"W 7.21" L32 N72'35'6"E 27.59" L32 N02'26'55"E 27.59"	LINE TABLE BEAMING SOTOZITA NB737701*W NB737701*W NB737701*W S235728*W	POWER POLE IS O.6" NORTH OF PROFERTY LIVE PROFERTY LIVE PROFERTY LIVE
ECORD OF SURVEY IFIC INTERNATIONAL TERMINALS EASEMENTS COUNTY, WASHINGTON 7-17-2012 JUB NO. 7-17-2012 SHEET 14 UF 14 11=200' SHEET 14 UF 14		CURVE CURVE TABLE CI 12:21:48 820.00' 175.94' CI 30:39:55'' 135.00' 136.6''	NALS



May 19, 2020

Whatcom County Sheriff's Office Attn: Station Deputy 311 Grand Avenue Bellingham, WA 98225

RE: No Trespassing Letter - Pacific International Holdings Property at Cherry Point

Dear Whatcom County Sheriff's Office ("WCSO"),

Following up on WSCO's May 11, 2020 request for submitting a "No Trespassing" letter (see **Exhibit A**), Pacific International Holdings, LLC ("PIH") owns 1097-acres of uplands and 14-acres of tidelands within the Cherry Point Industrial District in Whatcom County, Washington State (the "Property"). The Property is adjacent to the BP Cherry Point Refinery and ALCO Intalco Works. A boundary map of the property can be found in **Exhibit B** and a list of parcel numbers can be found in **Exhibit C**. All the Property in the exhibits are privately held. There are no public access agreements to the Property.

The Property has been experiencing an increase in unauthorized uses and trespassing specifically at the Gulf Road beach and behind the gate at Henry Road. We have reported illegal dumping, abandoned vehicle, cutting firewood, setting beach fires, property destruction by ATVs and 4x4 trucks and the use of firearms, alcohol and drugs on the Property. The Property owners do not allow any of these activities.

Please note, the Property owners do not have a cooperative hunting agreement with Washington Department of Fish & Wildlife and do not have a public access agreement to any of our property, including upland, shoreline and tidelands. Whatcom County has a 40' easement across PIH's property for the Gulf Road. There is no public access granted beyond this 40' right of way. We are working to control unauthorized and illegal uses of our property and are requesting extra patrols from Whatcom County Sheriff to help reduce incidents of trespass. Currently we have three open case numbers. They are:

- 20A14087 Hit and run, Trespass
- 20A14205 Trespass
- 20A14169 Cutting wood

These activities pose a security risk to the neighboring property owners, their facilities, employees and a safety risk to our employees and contractors working on the site, in addition to creating damage to the Property and a liability issue. To protect the Property, we are replacing the No Trespassing, No Parking and No Hunting signs that have been removed or damaged.

If the WCSO has questions or want to discuss security issues at Cherry Point, please don't hesitate to call me at (206) 654-3510. Thank you for your assistance.



Sincerely,

Ship Sahlin

Skip Sahlin

cc: BP Cherry Point FSO



Exhibit A: WSCO Letter Request

-----Original Message-----From: crimereport@co.whatcom.wa.us <crimereport@co.whatcom.wa.us> Sent: Monday, May 11, 2020 11:45 AM To: Skip Sahlin <<u>Skip.Sahlin@SSAMarine.com</u>> Subject: Crime Report Incident

We are unable to accept the report you recently filed with the Sheriff's Office. The reviewing deputy made the following comments regarding the reason for not accepting the report:

Good Morning Sir, Please submit a "No Trespassing" letter and mail the hard copy to: Whatcom County Sheriff's Office 311 Grand Ave. Bellingham, WA.98225 Attn: Station Deputy

WCSO requires a written letter on file. Thank you and have a great day.

Thank you.

-----Original Message-----From: crimereport@co.whatcom.wa.us <crimereport@co.whatcom.wa.us> Sent: Friday, May 8, 2020 4:28 PM To: Skip Sahlin <<u>Skip.Sahlin@SSAMarine.com</u>> Subject: Crime Report Incident

Thank you for using our online reporting system. Your report has been received by the Sheriff's Office, and will be reviewed as soon as possible.

If further information is necessary you will be contacted by either phone or email. If you need to contact the Sheriff's Office please call 360-778-6600.



Exhibit B: Pacific International Holdings Parcel Map






Exhibit C: Pacific International Holdings Parcels

Cherry Point Property

Pacific International Holdings, LLC

	Property	Parc	el		Upland	Tideland		
#	ID	Township	Х	Y	Acre	Acre	Туре	Ownership
1	87578	0390117	473	110	71.00	0.00	9130	Pacific International Holdings, LLC
2	87567	0390117	067	334	177.72	0.00	9130	Pacific International Holdings, LLC
3	87570	0390117	205	467	148.46	0.00	9130	Pacific International Holdings, LLC
4	87566	0390117	065	466	510.29	0.00	4911	Pacific International Holdings, LLC
5	87585	0390118	117	050	22.51	0.00	9130	Pacific International Holdings, LLC
6	87591	0390119	198	377	0.00	2.39	9350	Pacific International Holdings, LLC
7	87592	0390119	199	451	6.12	0.00	9130	Pacific International Holdings, LLC
8	87593	0390119	214	451	5.53	0.00	9130	Pacific International Holdings, LLC
9	87594	0390119	246	354	0.00	3.73	9350	Pacific International Holdings, LLC
10	87595	0390119	252	449	26.12	0.00	4811	Pacific International Holdings, LLC
11	87596	0390119	298	423	15.02	1.38	9130	Pacific International Holdings, LLC
12	87597	0390119	327	425	11.42	0.91	9130	Pacific International Holdings, LLC
13	87598	0390119	349	425	11.95	0.85	9130	Pacific International Holdings, LLC
14	87599	0390119	388	424	27.76	1.71	4811	Pacific International Holdings, LLC
15	87600	0390119	424	335	0.52	0.00	9130	Pacific International Holdings, LLC
16	87601	0390119	438	360	10.47	1.25	9130	Pacific International Holdings, LLC
17	87603	0390119	454	299	0.63	0.58	9110	Pacific International Holdings, LLC
18	87604	0390119	469	346	6.66	1.04	9130	Pacific International Holdings, LLC
19	87589	0390119	092	500	32.63	0.00	9130	Pacific International Holdings, LLC
20	87590	0390119	172	456	11.96	0.00	9130	Pacific International Holdings, LLC
21	112880	0395124	546	546	0.30	0.00	9130	Pacific International Holdings, LLC
		Total			1097.07	13.84		