# Lighthouse Marine Park Boat Ramp Update 2019









Point Roberts, Washington

1/4 1/

1 Mile








#### **Site Conditions**

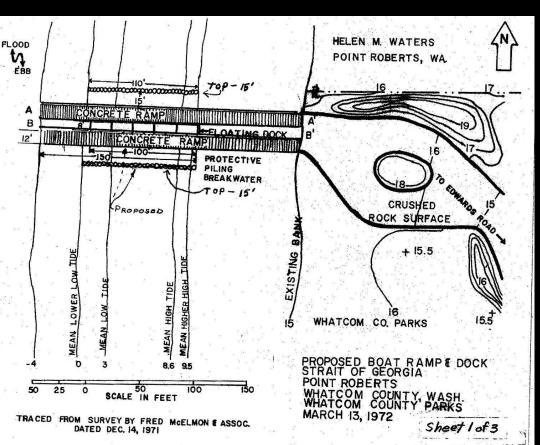
**Strait of Georgia Statistics** 

- 135 Miles long
- 20 Miles wide
- Covers more than 2,600 square miles
- Regularly experiences rough wind & wave conditions



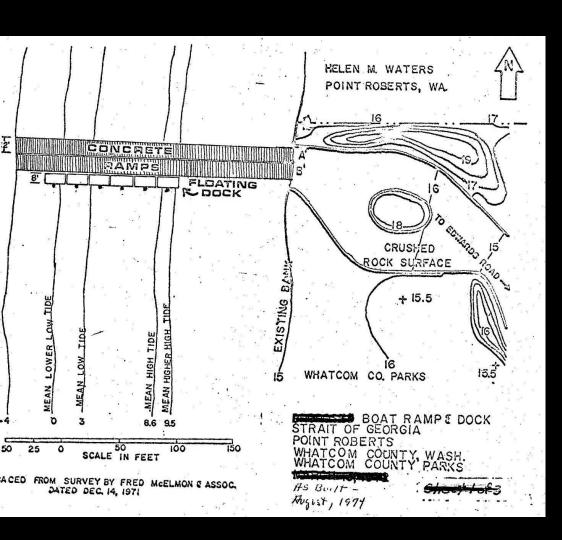


## Project Background



- Original Proposal (1972)
  - Concrete Ramps
  - Boarding Float
  - North & South PileBreakwater Structures

### Project Background




- Installation (1974)
  - Concrete Ramp
  - Boarding Float
  - EliminatedBreakwaterStructures
- Repair History
  - 1992 Float & PileReplacement

# Project Background



- 2012-2015 Design, Engineering, permitting & Construction
- Regulatory Requirements
  - Limited grounding area (no more than 20% of total)
  - Light penetration (60% light penetration through dock)
- Installation
  - Weight of dock limited to park equipment lifting capacity



# Seasonal Launch

 May – September Season

Installation & Maintenance Effort

- Lower use
  - Changes in Fishing Regulations
  - USA-CAN Border Crossing Complications
- Alternative Launch Sites



# LIGHTHOUSE MARINE PARK BOARDING FLOAT

**BOARDING FLOAT DAMAGE 6/29/2018** 

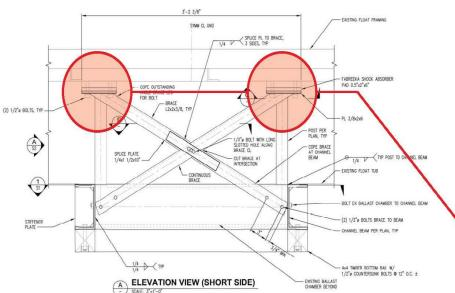








BOARDING FLOAT RE-INSTALLED 8/4/2016



GROUNDING FRAME REDESIGN 1/02/2016 - 5/10/2016



GROUNDTING FRAME INSTALLATION 6/28/2016 - 7/29/2018

## **Options**

 Option 1 – Council can authorize additional funding (\$50,000) and repair the boarding platform for the 2019 season.

 Option 2 – Boarding float can be removed from the launch, repurposed in a different park location. Maintain concrete launch for public use.

