
Attachment E



2021 Annual Bridge Report



Prepared by the Whatcom County Public Works Bridge and Hydraulic Group Submitted September 2022

Whatcom County 2021 Bridge Report

Submitted: September 2022

This bridge report is prepared by Whatcom County Public Works Bridge and Hydraulic Section under the direction of the County Engineer each year to fulfill requirements of the Washington Administrative Code (WAC) 136-20-060. This WAC requires the County Engineer's report of bridge inspections as follows:

"Each county engineer shall furnish the county legislative authority with a written report of the findings of the bridge inspection effort. This report shall be made available to said authority and shall be consulted during the preparation of the proposed six-year transportation program revision. The report shall include the county engineer's recommendations as to replacement, repair or load restriction for each deficient bridge. The resolution of adoption of the six-year transportation program shall include assurances to the effect that the county engineer's report with respect to deficient bridges was available to said authority during the preparation of the program. It is highly recommended that deficient short span bridges, drainage structures, and large culverts be included in said report.".

Prepared by:

Carl Hendricks

Bridge Inspection Team Leader - Bridge & Hydraulics

Reviewed by:

James E. Lee, P.E.

Engineering Manager – Bridge & Hydraulics

Approved by: James P. Karcher, P.E. County Engineer

Cover Photo:

Lummi Island Transfer Span Bridge No. 507 is a key part of the Lummi Island ferry system. This 96-foot long structure was constructed in the 1980's and received a new coating system in 2020.

Table of Contents

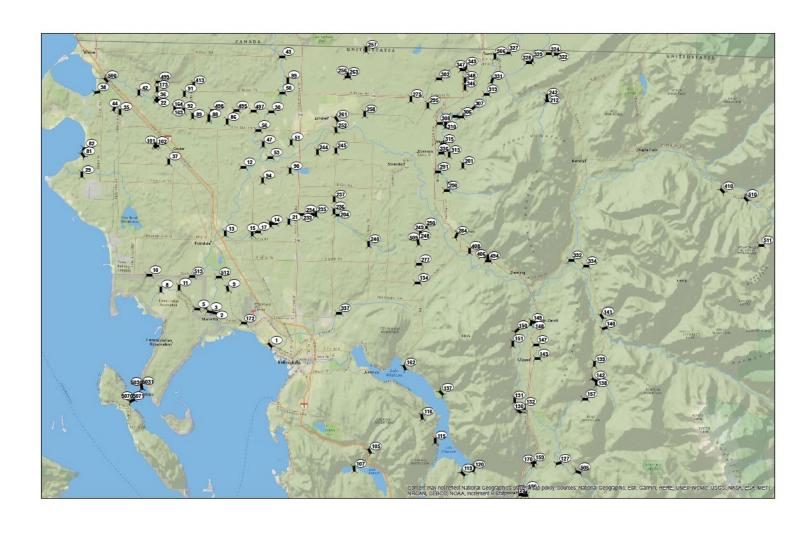
WAC 136-20-060 and signature page	2
Table of Contents	3
Acronyms	4
Whatcom County Bridge Location Map	5
Executive Summary	6
Bridge Inventory Summary	7
Bridge Inspection and Findings	9
Load, Height and Width Restricted Bridges	11
Bridge Replacement and Rehabilitation Plan for Deficient Bridges	13
Maintenance and Repair Activities	17
Glossary of Bridge Terms	18
Appendix A – Whatcom County Bridge Inventory	22
Appendix B – Large Culvert Inventory	29

Acronyms

The following is a list of common acronyms widely used in the bridge inspection field:

ADT	Average Daily Traffic
BRAC	Bridge Replacement Advisory Committee
FHWA	Federal Highway Administration
FO	Functionally Obsolete
HBRRP	Highway Bridge Replacement and Rehabilitation Program
NBIS	National Bridge Inspection Standards
SD	Structurally Deficient
SID	Structure Identification Number
SR	Sufficiency Rating
UBIT	Under Bridge Inspection Truck
WAC	Washington Administrative Code
WSDOT	Washington State Department of Transportation

Whatcom County Bridge Location Map



Executive Summary

This report has been completed in compliance with WAC 136-20-060, which requires that each County Engineer furnish a written resume of the county's bridge inspection efforts to the county legislative authority. It is also the intention of this report that information presented here be incorporated into a comprehensive program strategy to preserve the county's roadways. This report summarizes the status of the Whatcom County Bridge Program for calendar year 2021.

Whatcom County's bridge inventory is vital in connecting the nearly 974 miles of County roads and providing for the safe and efficient movement of people and freight. Specifically, bridges on key transportation and freight corridors are monitored closely to prevent bridges on these routes from becoming restricted.

One of the key overall Bridge Program goals is to replace or rehabilitate bridges that are considered structurally deficient (SD) per the National Bridge Inspection Standards (NBIS). At the end of 2021 Whatcom County had a total of 163 bridges in the overall inventory and 8 of these bridges were designated as SD. Of those 8 bridges, 4 were actively worked on in 2021 for future replacement or rehabilitation. For a comprehensive list of the SD bridges please see Exhibit C.

As recommended in WAC 136-20-060 Whatcom County also inspects large culverts with a diameter of 4' or larger. Bridge Program staff inspected 236 of these structures in 2020 and 2021. A complete list of these large diameter culverts is included in Appendix B.

2021 Bridge Program Highlights

- Whatcom County bridge inventory consists of 163 structures.
- A total of 93 Whatcom County bridge condition inspections were completed in 2021.
- Whatcom County provided bridge inspection services for 56 structures owned by outside local agencies.
- A total of 37 bridge repair and maintenance work orders were completed by the Maintenance & Operations Bridge Crew.
- The Gooseberry Point Terminal Preservation Project was completed during the Whatcom Chief dry dock period in September of 2021.
- The 2021 Small Area Paving Project was completed which repaired approach settlement at 15 bridges across Whatcom County and provided HMA paving support to other Public Works projects as needed.

Bridge Inventory Summary

Of the 163 structures in the Whatcom County inventory 5 are all timber construction, 101 are of primarily concrete construction, 7 are predominately steel (all of which are fracture critical) and the remainder are a combination of these materials. See Appendix A for a complete list of Whatcom County Bridges.



Goshen Road/Anderson Creek Bridge No. 248 is typical of the concrete channel beam girder with timber pile and cap construction which is the most prevalent bridge type in the county inventory.

Lummi Island Ferry Terminals

The Gooseberry Point and Lummi Island Ferry Terminal approach and transfer spans are considered bridge structures and are inspected and maintained just like the other bridges in the county inventory. These consist of a steel transfer span and a timber approach span at the Gooseberry Point terminal and a steel transfer span and a reinforced concreted girder approach span at the Lummi Island terminal.



Gooseberry Point Terminal

Short Span Bridges

The National Bridge Inspection Standards do not require short span bridges (span length of 20 feet or less) be reported to FHWA. Out of the 163 bridges in the Whatcom County inventory, 25 of these bridges are classified as short span bridges. Even though the inspection reports and bridge information for short span bridges are not reported to WSDOT or FHWA, Whatcom County inspects and operates these bridges the same as the larger, federally reported bridges in our inventory.

Outside Local Agency Bridges

The Whatcom County Bridge program provides inspection services to local agencies upon request and when there is sufficient capacity and no compromise to the county program. The county works with cities under inter-local agreements (ILA), with conditions set forth in the Revised Code of Washington (RCW) Chapter 39.34. The county's services are provided primarily to local agencies that lack expertise and resources to inspect and maintain their bridge inventory. In 2021 the county provided inspection services on 56 structures for outside local agencies.

Local Agency	Number of bridges inspected in 2021
City of Everson	1
City of Sumas	2
City of Bellingham	41
City of Lynden	11
Port of Bellingham	1 (ferry terminal)

Summary of outside local agency bridges inspected in 2021

Oversize/Overweight Load Permits

There were 123 oversize/overweight permits issued in 2021 and of those 41 involved routes over county owned bridges. Bridge program staff reviews these applications to ensure that these oversize/overweight loads can cross these bridges without causing any harm to the structure.



Height restriction sign posted on the Slater Road/Nooksack River Bridge No. 512

Bridge Inspections and Findings

Bridge inspections are performed in accordance with the National Bridge Inspection Standards (NBIS) in conformance with 23 CFR 650.3. The standards mandate that all public agencies with a bridge inventory inspect and report the findings at a minimum of once every two years (routine inspection). Special inspections are required for bridges that cannot be given close or adequate inspection from the ground. For these bridges an Under-Bridge Inspection Truck (UBIT) is required. Steel bridges with fracture critical members may also require special inspections with special inspection equipment. A third category of special inspections are the Under Water Inspections which are required every five years for bridges with piers that extend below ordinary low-water levels.

During bridge inspections, the current condition of each bridge element is noted. The deficiencies are coded to NBIS standards and show the degree of deterioration in various elements, the three primary elements being:

- Deck,
- Superstructure, and
- Substructure.

As deterioration accelerates, the coding values drop and work orders for repairs are issued. In the case where the coding factors are extremely low, recommendations are made for repair, replacement or rehabilitation. Bridges with identified deficiencies may be inspected or monitored at more frequent intervals. The results of our inspection program are forwarded to the Washington State Department of Transportation (WSDOT) for review. Once the report has been accepted by WSDOT it is made available to the Federal Highway Administration (FHWA).

The NBIS utilizes information from the latest bridge inspection to determine the Sufficiency Rating (SR) which is a calculated rating based on information from the most recent bridge inspection. The SR is a number from 0 to 100 with 100 being an entirely sufficient bridge, and 0 being an entirely insufficient or deficient bridge. Items that factor into the determination of the SR include: load bearing capacity, average daily traffic, availability and length of detour, the geometry of the bridge and the risk of scour on bridge foundations at waterway crossings.

Whatcom County owns 2 bridges located on designated truck freight routes with a T-2 classification (there are no T-1 routes currently designated on Whatcom County roads). T-2 freight routes are defined as carrying 4 million to 10 million annual gross tonnage and serve as vital transportation corridors in Whatcom County. Hannegan Road from State Route 542 (Mt. Baker Highway) north to State Route 544 (Pole Road) is classified as a T-2 freight route and includes two county owned bridges; Hannegan Road/Ten Mile Creek Bridge No. 236 and Hannegan Road/Four Mile Creek Bridge No. 237. Both of the bridges are open unrestricted to full legal loads allowing for the efficient and safe movement of freight and goods.

See Exhibit A for our master list of special inspections and details on inspection frequencies and schedules for all of our UBIT and underwater bridge inspections.




Photo of M&O's bridge inspection platform in use on Mosquito Lake Road/NF Nooksack River Bridge No. 332

Exhibit "A" - Master List of Special Inspection and Equipment Needs

Bridge #	Bridge Name	Most Recent Fracture Critical Inspection Date	Most Recent Underwater Inspection Date	UBIT/Platform Frequency
3	MARIETTA	-	September 2017	72 months
107	NORTH LAKE SAMISH	-	July 2020	
115	HIGH BRIDGE	-	-	48 months
140	MIDDLE FORK	MIDDLE FORK August 2020 -		24 months
252	NOOKSACK RIVER	March 2020	September 2020	24 months
332	NORTH FORK April 2021 -		-	24 months
421	ROCKY CREEK	Y CREEK April 2021 -		24 months
500	DAKOTA CREEK	AKOTA CREEK		48 months
503	GOOSEBERRY FERRY SLIP	October 2020	March 2020	-
507	LUMMI ISLAND FERRY SLIP	October 2020	March 2020	-
512	NOOKSACK RIVER	April 2021	-	24 months

Load, Height and Width Restricted Bridges

Each bridge is required to have a "Load Rating" calculation. The Load Rating establishes how much weight the bridge can carry for several standard configurations of vehicle axle loads. Bridges which have load rating factors less than 1 are required to have the applicable weight restriction posted. At the end of 2021 Whatcom County had 36 bridges posted for weight restrictions.

In 2017 WSDOT introduced new load posting requirements issued by FHWA regarding the load rating and posting of Single Unit Vehicles (SUV) and Emergency Vehicles for bridges which fall under the NBIS. SUV's are single unit trucks with tightly spaced axles such as garbage trucks and construction equipment which have become more prevalent during the last decade. SUV truck configurations range from 4 to 7-axles

FHWA requires that all Group 1 bridges, defined as a bridge with an AASHTO 1, 2 or 3 rating factor of less than 1.3, have a new load rating completed by June 2020. Whatcom County has approximately 58 bridges which fall in this Group 1 category. Whatcom County completed all of these Group 1 bridges in August of 2019, well ahead of schedule. The remainder of the bridge inventory will be included in the Group 2 load rating effort which begin in 2020 and is scheduled to be completed in 2022.

Bridges that have height restrictions of 15'-3" or less are required to be posted with the allowable height. Whatcom County has two roads passing through height restricted bridge structures, both of which are steel truss structures. They are Slater Road/Nooksack River Bridge No. 512 and Mosquito Lake Road/Middle Fork Nooksack River Bridge No. 140. The list of current load, height and width restricted bridges is shown in Exhibit 'B'.

Exhibit "B" - Load, Height and Width Restricted Bridges

Exhibit "B" – Load, Height and Width Restricted Bridges							
			Restricted	Restricted	Bridge Posted		
Bridge No.	Road Name	Features Crossed	Width	Vertical	for Load		
			(FT)	Clearance (FT)	Restriction		
13	BARRETT ROAD	BARRETT CREEK			Yes		
14	ALDRICH ROAD	TENMILE CREEK			Yes		
15	NORTHWEST DRIVE	TENMILE CREEK			Yes		
30	LOOMIS TRAIL ROAD	BERTRAND CREEK			Yes		
44	BRIDGE WAY	CALIFORNIA CREEK	16		Yes		
51	FLYNN ROAD	FISHTRAP CREEK	16		Yes		
53	RIVER ROAD	FISHTRAP CREEK			Yes		
81	JACKSON ROAD.	TERRELL CREEK			Yes		
91	STEIN ROAD	DAKOTA CR. TRIB.			Yes		
105	MANLEY ROAD	SILVER CREEK	11.3				
106	NULLE ROAD	FRIDAY CREEK			Yes		
107	N. LAKE SAMMISH DRIVE	LAKE SAMMISH	12		Yes		
130	TURKINGTON ROAD	JONES CREEK			Yes		
147	NELSON ROAD	BLACK SLOUGH			Yes		
132	HUDSON ROAD	JONES CREEK	15				
140	MOSQUITO LK ROAD	MIDDLE FORK	13.2	18			
149	POTTER ROAD	SLOUGH			Yes		
151	HILLSIDE ROAD	SIGITOWITZ CREEK			Yes		
163	CUSTER SCHOOL ROAD	DAKOTA CR TRIB			Yes		
164	CUSTER SCHOOL ROAD	DAKOTA CREEK			Yes		
173	VALLEY VIEW ROAD	HAYNIE CREEK			Yes		
206	GARRISON ROAD	SUMAS RIVER			Yes		
248	GOSHEN ROAD	ANDERSON CREEK			Yes		
250	MARTIN ROAD	ANDERSON CREEK			Yes		
256	ASSINK ROAD	FISHTRAP CREEK			Yes		
284	LIND ROAD	SMITH CREEK			Yes		
290	MACK ROAD	SUMAS RIVER			Yes		
295	VAN BUREN ROAD	JOHNSON CREEK			Yes		
303	LINDSAY ROAD	SUMAS RIVER			Yes		
308	ALM ROAD	SUMAS RIVER			Yes		
309	GILLIES ROAD	SUMAS RIVER			Yes		
310	GILLIES ROAD	SUMAS RIVER			Yes		
313	OAT COLES ROAD	SWIFT CREEK	15				
327	JONES ROAD	SUMAS RIVER			Yes		
332	MOSQUITO LK RD	NORTH FORK			Yes		
413	DELTA LINE ROAD	DAKOTA CREEK			Yes		
503	FERRY-LUMMI TRANSFER SPAN	HALE PASSAGE	12		Yes		
503A	FERRY-LUMMI APPROACH	HALE PASSAGE			Yes		
506	HERON LANE	JOHNSON CREEK	12				
507	FERRY-GP TRANSFER SPAN	HALE PASSAGE	14		Yes		
507A	FERRY-GP APPROACH	HALE PASSAGE	14		Yes		
510	COAL CREEK ROAD	GALLOP CREEK	14				
512	SLATER ROAD	NOOKSACK RIVER		15			
	I	1			1		



Posted weight restrictions for Jackson Road/Terrell Creek Bridge No. 81 showing AASHTO 1, 2 & 3 and single unit vehicles 4-axles through 7-axles restrictions.

Bridge Replacement and Rehabilitation Plans for Structurally Deficient Bridges

One area of emphasis within the Bridge Program is to address bridges that are classified as structurally deficient (SD) per NBIS. This is typically done via either replacement or rehabilitation of the structurally deficient structure. The four (4) SD bridges listed below were actively worked on in 2021:

- North Lake Samish Bridge No. 107 Replacement TS&L completed in 2017, design, permitting
 and real estate work to be completed in 2022. Approximately \$9 million in federal bridge
 replacement funds have been secured for the construction phase of this project which will occur
 in 2023.
- 2. Jackson Road/Terrell Creek Bridge No. 81 Replacement TS&L initiated in 2020 including community engagement and preliminary engineering work. Outside funds will be pursued for the construction phase of this project. Construction year is yet to be determined for this project.
- 3. Goshen Road/Anderson Creek Bridge No. 248 Replacement approximately \$4 million in federal bridge replacement funds have been received for the design and construction phases of this project. Design work began in late 2020 with construction scheduled in 2024.

4. Gooseberry Pt Approach Span, No. 503A – design work completed in 2020 for repairs to this all timber structure which include cap repairs, cross bracing replacement, pedestrian structure support repairs and timber decking replacement. Work will be accomplished by M&O forces over the next few years as schedule allows.

The list of current SD bridges is shown in Exhibit 'C.'

2021 Bridge Program Construction Projects

Gooseberry Point Terminal Preservation Project

This project included preparation work and application of new paint systems on the transfer span, tower assemblies and apron at the Gooseberry Point ferry terminal. Work was completed during the 3-week dry dock period for the Whatcom Chief in September of 2021.



Picture of terminal preservation work at the Gooseberry Point ferry terminal.

2021 Small Area Paving Project
This work included addressing settlement at bridge approaches on 15 bridges throughout Whatcom
County. Work also included providing hot mix asphalt support on the Truck Road Fish Passage project and the Innis Creek Road repairs.



Photo of typical bridge approach repair completed as part of the 2021 Small Area Paving Project.

Exhibit "C" - Structurally Deficient Bridges

Bridge No.	Bridge Name	Deficiency's	Sufficiency Rating	Status
1	LITTLE SQUALICUM	Delamination of Deck, Cap Beam Capacity	59.95	Monitoring
81	JACKSON RD.	Timber Cap and Pile Deterioration	24.19	TS&L study initiated in 2020.
107	NORTH LAKE SAMISH	Timber Girder Section Loss	14.02	TS&L Study Complete – Design for replacement bridge underway. Federal bridge replacements funds secured in 2019 for construction phase which is scheduled for either 2022 or 2023.
172	BNSF RR	Deck Deterioration	75.45	Monitoring
248	ANDERSON CR	Timber Cap and Pile Deterioration	37.16	Federal bridge replacement funds secured in 2019 for replacement of existing bridge. Preliminary engineering work began in 2020 with construction scheduled in 2024.
250	ANDERSON CR	Timber Cap and Pile Deterioration	41.00	Monitoring
503A	GOOSEBERRY PT APPROACH SPAN	Timber Deck Deterioration	22.56	Deck replacement work scheduled and on-going as schedule allows.
509	SALAKANUM WAY	Timber Cap Deterioration	54.30	Monitoring

Large Culvert Inventory

In 2020 and 2021 Whatcom County Bridge Program inspectors completed inspection of all culverts with a diameter of 4' or greater located on the County road system. All told 236 structures were inspected as part of this effort.

All culvert inspections are completed using FHWA publication No. FHWA-CFL/TD-10-005 titled "Culvert Assessment and Decision Making Procedures Manual" dated September 2010. As part of the inspection effort each culvert is given an overall condition rating and any needed

repairs or maintenance work was forwarded to Maintenance & Operations. These large diameter culverts will continue to be inspected moving forward on a regular basis. For a detailed list of the large diameter culverts inspected in 2020 and 2021 please Appendix "B".

Maintenance and Repair Activities

The majority of bridge repair and maintenance work is done by Whatcom County Maintenance & Operation crews, with support from outside contractors and vendors as needed. During 2021 Maintenance & Operation crews washed all of the bridges in the County inventory. In addition, the majority of the bridges were brushed to support ongoing maintenance, repair and inspection activities. The Maintenance & Operations crews also provide support for routine bridge inspections by utilizing the county owned hydra platform for access to bridges as needed.

Thirty-seven (37) maintenance work orders were completed in 2021 which are listed in Exhibit D.

Exhibit "D" - Maintenance Work Orders Completed in 2021

Bridge No.	Bridge Name	Work Completed	Date Repaired
212	South Pass Road	Repair scour along bridge approach	January 2021
139	Mosquito Lake Road	Remove debris from under bridge	January 2021
275	Trap Line Road	Grind & repair damaged approach	January 2021
284	Lind Road	Grind & repair damaged approach	January 2021
322	Jones Road	Repair damaged approach	February 2021
12	Harksell Road	Repair exposed rebar	February 2021
308	Alm Road	Repair exposed rebar	February 2021
14	Aldrich Road	Install seismic brackets	February 2021
327	Jones Road	Grind & repair damaged approach	March 2021
51	Flynn Road	Resurface approach to match bridge	March 2021
503	Gooseberry Terminal	Crack seal deck approach	April 2021
507	Lummi Terminal	Crack seal deck approach	April 2021
101	Loomis Trail Road	Reset bridge deck channel beams	May 2021
90	Old Guide Road	Repair potholes in bridge approach	June 2021
206	Garrison Road	Repair potholes in bridge approach	June 2021
512	Slater Road	Repair leaking stormwater pipe	June 2021
505	Saxon Road	Repair and replace missing deck drains	July 2021
308	Alm Road	Repair exposed rebar/seal picking holes	July 2021
506	Heron Road	Remove debris dumped on bridge	July 2021
163	Custer School Road	Repair exposed rebar	July 2021
164	Custer School Road	Repair exposed rebar	July 2021
164	Custer School Road	Remove two layers of timber bulkhead	July 2021

Bridge No.	Bridge Name	Work Completed	Date Repaired
7	Ferndale Road	Remove sediment from bearings	July 2021
16	West Hemmi Road	Clean bridge joints	July 2021
223	Ten Mile Road	Repair exposed rebar	July 2021
126	Innis Creek Road	Remove sediment from under bridge	August 2021
137	Northshore Road	Clean bearing pads/remove debris	August 2021
295	Van Buren Road	Install seismic brackets	August 2021
295	5 Van Buren Road Remove plastic from underside of bridge		August 2021
288	Oat Coles Road	Repair exposed rebar	September 2021
86	Enterprise Road	Repair pothole in approach	November 2021
141	Mosquito Lake Road	Repair damaged abutment	December 2021
310	Gillies Road	Clean debris and mud from bridge	December 2021
126	Innis Creek Road	Remove woody debris	December 2021
334	Mosquito Lake Road	Remove woody debris	December 2021
500	Portal Way	Replace restraining anchors	December 2021
147	Nelson Road	Patch west approach	December 2021

Glossary of Bridge Terms

Abutment – a substructure supporting the end of a single span, or the extreme end of a multi-span super-structure and, in general, retaining or supporting the bridge approach fill.

Approach span – the span or spans connecting the abutment with the main span or spans.

Back wall -the top-most portion of an abutment functioning primarily as a retaining wall to contain approach roadway fill.

Beam -a linear structural member designed to span from one support to another.

Bent – a supporting unit of the beams of a span made up of one or more column or column-like members connected at their top-most ends by a cap, strut, or other horizontal member.

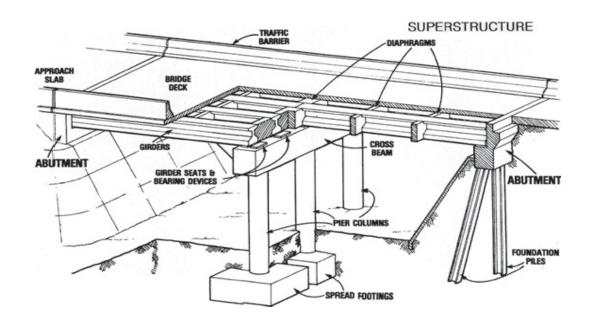
Box Girder –a support beam that is a hollow box; Its cross-section is a rectangle or square.

Bracing –a system of tension or compression members, or a combination of these, connected to The parts to be supported or strengthened by a truss or frame. It transfers wind, dynamic, impact, and vibratory stresses to the substructure and gives rigidity throughout the complete assemblage. Can also refer to diagonal members that tie two or more columns of a bent together.

Cap – the horizontally-oriented, top-most piece or member of a bent sewing to distribute the beam loads upon the columns and to hold the beams in their proper relative positions.

Cast-in-Place – concrete poured within form work on site to create a structural element in its final position.

Catwalks – temporary foot bridges, used by bridge inspection personnel.



Chord – in a truss, the upper-most and the lower- most longitudinal members, extending the full length of the truss.

Column – a vertical structural member that transfers dead and live load from the bridge deck and girders to the footings or shafts.

Column crosses brace – transverse brace between two main longitudinal members.

Compression – a type of stress involving a pressing or squeezing together; tends to shorten a member; opposite of tension.

Culvert – a pipe or small structure used for drain- age under a road, railroad or other embankment. A culvert with a span length greater than 20 feet

Is included in the National Bridge Inventory and Receives a rating using the NBI scale.

Dead load –a static load due to the weight of the structure itself.

Deck – the roadway portion of a bridge that provides direct support for vehicular and pedestrian traffic.

Deck bridge – a bridge in which the supporting members are all beneath the roadway.

Deck truss – a bridge whose roadway is supported from beneath by a truss.

Diagonal – a sloping structural member of a truss or bracing system.

Elastomeric pads — rectangular pads made of neoprene, found between the sub-structure and superstructure that bears the entire weight of the superstructure. Elastomeric pads can deform to al-low for thermal movements of the superstructure.

End wall —the wall located directly under each end of a bridge that holds back approach roadway fills. The end wall is part of the abutment.

Expansion joint —A joint designed to provide means for expansion and contraction movements produced by temperature changes, load, or other forces.

Fatigue – Cause of structural deficiencies, usually due to repetitive loading over time.

Footing – The enlarged, lower portion of a substructure that distributes the structure load either to the earth or to supporting piles; the most common footing is the concrete slab; "footer" is a colloquial term for footing.

Fracture critical member –a member in tension or with a tension element whose failure would probably cause a portion of or the entire bridge to collapse.

Girder – a main support member for the structure that usually receives loads from floor beams and stringers; also, any large beam, especially if built up.

Hanger – a tension member serving to suspend an attached member.

Hinge – a point in a structure at which a member is free to rotate.

Live load – vehicular traffic, wind, water; and/or earthquakes.

Lower chord – the bottom horizontal member of a truss.

Main beam -a beam supporting the spans and bearing directly onto a column or wall.

Member – an individual angle, beam, plate, or built piece intended to become an integral part of an assembled frame or structure.

Oscillation — a periodic movement back and forth between two extreme limits. An example is the string of a guitar that has been plucked. Its vibration back and forth is one oscillation. A vibration is described by its size (amplitude), its oscillation rate (frequency), and its timing (phase). In a suspension bridge, oscillation results from energy collected and stored by the bridge. If a part of the bridge has to store more energy than it is capable of storing, that part will probably fail.

Pier – a structure comprised of stone, concrete, brick, steel, or wood that supports the ends of the spans of a multispan superstructure at an intermediate location between abutments. A pier is usually a solid structure as opposed to a bent, which is usually made up of columns.

Pile – a linear (vertical) member of timber, steel, concrete, or composite materials driven into the earth to carry structure loads into the soil.

Pile bent –A row of driven or placed piles with a pile cap to hold them in their correct positions; see "Bent."

Plate girder – a large, solid web plate with flange plates attached to the web plate by flange angles or fillet welds. Typically fabricated from steel.

Post or column – a member resisting compressive stresses, in a vertical or near vertical position.

Pre-cast girder – fabricated off site of Portland Cement Concrete, reinforcing steel and post-tensioning cables. These girders are shipped to the construction site by truck and hoisted into place by cranes.

Reinforced concrete – concrete with steel rein- forcing bars bonded within it to supply increased tensile strength and durability.

Scour – erosive action of removing streambed material around bridge substructure due to water flow. Scour is of particular concern during highwater events.

Short span bridge -these bridges have a single NBIS span length of 20 feet or less. They are typically supported by timber piles or shallow concrete footings.

Soffit —the underside of the bridge deck or sidewalk.

Spall –a concrete deficiency wherein a portion of the concrete surface is popped off from the main structure due to the expansive forces of corroding steel rebar underneath. This is especially common on older concrete bridges.

Span – The distance between piers, towers, or abutments.

Steel-A very hard and strong alloy of iron and carbon.

Stringer – a longitudinal beam (less than 30 feet long) supporting the bridge deck, and in large bridges, framed into or upon the floor beams.

Sufficiency rating -the sufficiency rating is a numeric value from I ℍ (a bridge in new condition) to 0 (a bridge incapable of carrying traffic). The sufficiency rating is the summation of four calculated values: Structural Adequacy and Safety, Serviceability and Functional Obsolescence, Essentiality for Public Use, and Special Reductions.

Substructure – the abutment, piers, grillage, or other structure built to support the span or spans of a bridge superstructure, and distributes all bridge loads to the ground surface. Includes abutments, piers, bents, and bearings.

Superstructure – the entire portion of a bridge structure which primarily receives and supports traffic loads and in turn transfers the reactions to the bridge substructure; usually consists of the deck and beams or, in the case of a truss bridge, the entire truss.

Tension – type of stress involving an action which pulls apart.

Tie – a member carrying tension.

Torsion - a twisting force or action.

Truss bridge – a bridge having a pair of trusses for the superstructure.

Upper chord -the top longitudinal member of a truss.

Web -the portion of a beam located between and connected to the flanges.

Welded joint – a joint in which the assembled elements and members are united through fusion of metal.

Wheel rail – a timber curb fastened directly to the deck, most commonly found on all-timber bridges.

Wing wall -walls that slant outward from the corners of the overall bridge that support roadway fill of the approach.

Appendix "A" – 2021 Whatcom County Bridge Inventory Total of 163 Bridges Including 25 Short Spans

Bridge No.	Bridge Name	Year Built	Structure Length	Structure Width	Traffic (adt)	Detour Length
1	LITTLE SQUALICUM	1933	270	35	3796	2
2	MARIETTA SLOUGH	1978	105	32	3746	7
3	MARIETTA	1936	420	32.9	3746	7
5	PORTAGE SLOUGH	1997	90	42	3700	6
7	SLOUGH BRIDGE	1979	90	32.1	1099	6
8	Red River	1997	82	31	284	3
9	SILVER CREEK	1953	31	25.5	70	0
10	Jordan Creek	2017	142	41	15000	4
11	RED RIVER	1920	126	25.5	5592	5
12	SCHNEIDER DITCH	1950	19	21.3	230	99
13	BARRETT CREEK	1969	57	25.5	1316	3
14	TEN MILE CR	1924	38	25.8	1192	2
15	TEN MILE CR	1935	83	43.2	4900	3
16	TEN MILE CR	1986	80	31	441	3
17	TEN MILE CR	1933	61	25.5	1185	2
19	SILVER CR	2020	16	33	6553	5
21	TEN MILE CR	1933	31	25.5	887	3
22	DAKOTA CR.	1930	31	25.7	167	4
29	TERRELL CREEK	2003	31	34	833	4
30	BERTRAND CR.	1938	126	33.1	1839	4
35	CALIFORNIA CR	1956	169	32.6	951	4
36	DAKOTA CR.	1934	75	25.5	820	4
37	CALIFORNIA CR	1923	40	32	558	3

Bridge No.	Bridge Name	Year Built	Structure Length	Structure Width	Traffic (adt)	Detour Length
38	DRAYTON HARBOR	1933	104	25.5	5082	3
42	DAKOTA CR.	1995	131	31.1	275	4
43	BERTRAND CR.	1995	118	37.4	924	5
44	Bridge Way	1922	85	16	10	99
47	BERTRAND CREEK	1950	82	36	1251	6
50	BERTRAND CR	2019	100	40	2988	4
51	FISHTRAP CR	1988	36	17	120	2
53	RIVER ROAD	2004	50	23.8	125	99
56	BERTRAND CREEK	1949	83	27	9097	6
81	JACKSON RD.	1975	62	25.5	977	4
82	TERRELL CREEK	1987	50	46.9	2766	3
86	DAKOTA CREEK	1956	18	36	1245	3
87	DAKOTA CREEK	2005	53	37	729	4
88	S. FORK DAKOTA CREEK	2005	53	37	729	4
89	DAKOTA CR.	1950	31	25.5	644	3
90	COUGAR CR	1947	19	25.5	433	2
91	DAKOTA CR TRIB	1906	50	25.5	150	4
92	DAKOTA CREEK	2000	55	32	720	4
94	COUGAR CR	1931	18	25.5	135	2
99	DRAINAGE DITCH	1932	19	25.5	190	5
101	CALIFORNIA CR	1949	31	25.9	365	3
102	CALIFORNIA CREEK	2004	31	25.5	190	4
105	MANLEY	2011	19	12.8	10	6

Bridge No.	Bridge Name	Year Built	Structure Length	Structure Width	Traffic (adt)	Detour Length
106	FRIDAY CR	1934	76	27	851	7
107	LAKE SAMISH	1953	251	29.9	955	7
115	HIGH BRIDGE	2006	228	37.5	2123	19
116	AUSTIN CREEK	2004	82	42.8	2481	7
119	BRANNIAN CREEK	2008	40	32.2	542	0
120	FIR CREEK	1944	20	25.5	545	0
121	DIVERSION CHANNEL	1944	20	25.5	545	0
124	NP RR	1955	126	31.4	120	5
125	Samish River	1998	69	32.3	114	3
126	INNIS CREEK	2007	40	24	103	3
127	SOUTH FORK	1998	276	31	250	99
130	JONES CR.	1951	31	25.9	338	0
131	MCCARTY CR	1975	70	23.8	338	99
132	HUDSON	1950	15	15	5	0
134	ANDERSON CR	1939	31	25.5	402	3
137	SMITH CREEK	1989	99	30.6	1010	99
138	HUTCHINSON CREEK	1945	31	25.5	337	21
139	MOSQUITO LK	1951	19	25	160	21
140	MIDDLE FORK	1915	423	16	117	21

Bridge No.	Bridge Name	Year Built	Structure Length	Structure Width	Traffic (adt)	Detour Length
141	PORTER CREEK	1936	31	25.5	135	21
142	JOHNSON CREEK	2004	24	0	337	21
143	BLACK SLOUGH	1934	19	25.6	170	99
147	BLACK SLOUGH	1934	31	21.3	66	4
148	SOUTH FORK	2015	360	30	700	99
149	SLOUGH	1934	76	25.5	636	99
150	LOW WATER CROSSING	1969	24	26	194	99
151	SIGITOWITZ CREEK	1950	31	25.5	250	0
157	HUTCHINSON CREEK	2005	72	32.2	818	21
159	DOREN RD	1958	19	29.5	224	3
162	OLSON CR	1940	19	25.5	1171	99
163	DAKOTA CR TRIB	1954	31	25.5	843	5
164	DAKOTA CR	1950	31	25.5	844	5
170	N. INNIS CREEK	1999	31	25.5	180	4
172	GN RR OVERPASS	1940	196	32.3	4200	1
173	HAYNIE CR	1956	38	25.5	820	4
174	SILVER CR	1958	19	21.3	194	99
201	SWIFT CR	1934	38	27	1425	6
204	TEN MILE CR	1934	38	25.5	372	5
206	SUMAS RIVER	1935	69	25.5	252	3
212	SAAR CREEK	2016	53	32.5	867	3
233	TEN MILE CR TRIB	1900	31	25.5	841	4
234	TEN MILE CR	1947	31	25.5	841	4
235	TEN MILE CR	1946	38	25.5	68	99

Bridge No.	Bridge Name	Year Built	Structure Length	Structure Width	Traffic (adt)	Detour Length
236	TEN MILE CR	1944	31	36	11198	5
237	FOUR MILE CREEK	1954	37	44	9411	6
240	TEN MILE CREEK	2012	40	32.2	645	3
242	SAAR CREEK	2004	104	29.7	118	3
244	SCOTT DITCH	1951	31	25.5	72	5
245	Scott Ditch	2009	77	42.7	9000	4
248	ANDERSON CR	1973	62	25.5	1114	4
249	ANDERSON CR	2019	82	30	150	4
250	ANDERSON CR	1958	31	30	80	0
252	NOOKSACK RIVER	1934	320	30	9332	12
256	ASSINK RD	1949	31	25.5	185	4
257	FISH TRAP CR	1950	31	27	300	5
258	KAMM SLOUGH	1956	19	25.5	838	5
261	Kamm Slough	2010	145	50	2400	4
263	FISH TRAP CR	1954	38	30.1	700	4
275	SQUAW CREEK	1963	19	25.5	866	4
277	ANDERSON CREEK	2005	53	40	4147	4
284	LIND	1955	31	25.5	50	99
288	SUMAS RIVER	1959	19	25.5	131	3
290	SUMAS RIVER	1932	31	25.5	106	3
291	SUMAS RIVER	2019	31	30	326	4
295	JOHNSON	1950	31	25.5	1031	2
302	JOHNSON CREEK	2010	53	32	240	5
303	SUMAS RIVER	1956	76	25.5	267	4
304	SUMAS RIVER	1993	60	32	263	3

Bridge No.	Bridge Name	Year Built	Structure Length	Structure Width	Traffic (adt)	Detour Length
306	SUMAS RIVER	1997	75	31	267	4
307	SUMAS RIVER	1953	60	25.5	1032	4
308	SUMAS RIVER	1947	69	25.5	261	2
309	SUMAS RIVER	1932	76	25.5	269	2
310	SUMAS RIVER	1947	57	25.5	209	2
313	SWIFT CR	2017	31	17.2	223	4
319	SUMAS RIVER	1949	31	25.5	250	3
322	SLEASMAN SLOUGH	1935	31	21.3	131	99
324	SLEASMAN SLOUGH	1935	19	25.5	120	5
325	SAAR CR	1946	31	27	113	6
327	SUMAS RIVER	1917	152	27	206	4
328	SAAR CR	1966	31	29.7	524	6
329	LENHART RD BR	1953	31	21.5	30	99
331	SUMAS RIVER	1943	82	25.5	922	3
332	NORTH FORK	1930	210	28	800	22
334	CANYON CR	1937	80	27	1050	23
336	SWIFT CR	1935	82	27	2340	3
337	SQUALICUM CR	1934	19	21.5	58	99
346	BONE CREEK	1946	10	0	270	4
347	JOHNSON CR	1955	31	21.3	40	99
348	DRAINAGE RELIEF	2002	12	23.5	172	40
349	JOHNSON CR	1945	47	29.3	567	2
406	SMITH CR	1974	19	22	149	99
408	SMITH CR	1958	31	21.5	56	99
410	HENDRICKS CREEK	1967	60	23.4	62	1
411	SMITH CR	1945	20	29	280	2
413	DAKOTA CR	1965	31	25.5	1485	4

Bridge No.	Bridge Name	Year Built	Structure Length	Structure Width	Traffic (adt)	Detour Length
421	ROCKY CREEK	1956	180	33.2	911	2
422	SULPHUR CREEK	2010	112	33	916	99
423	SANDY CREEK	1957	127	31.3	916	99
494	SMITH CREEK OVERFLOW	1946	84	27.5	1112	2
495	SOUTH FORK DAKOTA CREEK	1950	30	44.4	1500	4
497	BERTRAND CR TRIB	1950	21	30	1156	3
498	DAKOTA CREEK	2006	40	32	604	3
499	DAKOTA CREEK TRIB	1950	16	28	1434	4
500	DAKOTA CR	1928	335	31.5	1221	2
503	GOOSEBERRY FERRY SLIP	1950	70	13	1100	99
505	SKOOKUM CR	1980	101	26	100	99
506	JOHNSON CR	1944	72	14	25	99
507	LUMMI ISLAND FERRY SLIP	1978	96	17.5	1100	99
508	JOHNSON CREEK	1996	53	20	30	99
509	ANDERSON CREEK	1954	31	22.7	50	99
510	GALLOP CREEK	1952	65	16.6	16	99
511	DEEP CREEK	2000	31	21.3	15	99
512	NOOKSACK RIVER	1957	246	32.6	11192	7
513	RED RIVER	1957	104	36	11365	7
503A	FERRY SLIP APPR	1950	158	23.8	1250	99
507A	FERRY SLIP APPR	1978	60	17.5	1250	99

Appendix "B" – 2021 Whatcom County Large Culvert Inventory Total of 236 Structures

Culvert ID No.	Road Name	Location	Stream Name	Shape	Material	Diameter
LC202	CORNELL CREEK RD	0.37 MI FROM SR 542 (EAST END)	HENDRICK CREEK	RND	СМР	8
LC207	COAL CREEK RD	1.2 MILES FROM SR 542	UNKNOWN	RND	СМР	10
LC206	COAL CREEK RD	.74 MI SOUTH OF VAUGHN	GLACIER CREEK	RND	CMP	5
LC643	LAKEWAY DR	35' EAST OF EUCLID	GENEVA CREEK	RND	CONC	5
LC623	LAKE LOUISE RD	120' EAST OF WESTERN LANE	BEAVER CREEK	RND	СМР	6
LC622	LAKE LOUISE RD	300' WEST OF POLO PARK DR	BEAVER CREEK	вох	CONC	6X4
LC621	LAKE LOUISE RD	525' WEST OF LAKE LOUISE DR	UNKNOWN	вох	CONC	8X8
LC211	NOON RD	0.48 MI NORTH OF E SMITH RD	UNKNOWN	RND	СМР	8
LC616	NOON RD	0.30 MI SOUTH OF E SMITH RD	UNKNOWN	RND	СМР	6
LC615	NOON RD	0.20 MI SOUTH OF HUNTLEY RD	UNKNOWN	вох	CONC	3X6
LC614	NOON RD	0.39 MI NORTH OF SR 542	UNKNOWN	RND	CMP	5
LC633	VAN WYCK RD	0.68 MILES WEST OF NOON RD	UNKNOWN	RND	СМР	5
LC635 & LC636	DEWEY RD	0.18 MI SOUTH OF VAN WYCK RD	SQUALICUM CREEK	RND	СМР	6
LC203	NORTHFORK RD	0.95 MI NORTH OF MOSQUITO LAKE RD	UNKNOWN	RND	СМР	5
LC607	MOSQUITO LAKE RD	SOUTH OF SR 542	UNKNOWN	RND	СМР	11
LC610	MOSQUITO LAKE RD	SOUTH OF SR 9	UNKNOWN	RND	CONC	5
LC406	SUNSET AVE	WEST OF NORTHWEST RD	UNKNOWN	SQSH	СМР	8X7
LC404	GRAVELINE RD	0.17 MI NORTH OF SUNSET AVE	SILVER CREEK	SQSH	СМР	8X7
LC403	NORTHWEST RD	200' SOUTH OF SUNSET AVE	SILVER CREEK	RND	CONC	5
LC410	SLATER RD	225' WEST OF NORTHWEST RD.	BEAR CREEK	RND	CONC	6
LC634	HORTON RD	0.35 MI EAST OF SR 539	SPRING CREEK	RND	CONC	5
LC411	SEACREST DR	0.14 MILES SOUTH OF SUNRISE RD (LUMMI ISLAND)	UNKNOWN	вох	CONC	5X6

Culvert ID No.	Road Name	Location	Stream Name	Shape	Material	Diameter
LC205	CHASTEEN RD	AT TEN MILE RD	UNKNOWN	RND	CONC	5
LC209	E LAURAL RD	0.42 MI EAST OF SR 539	CRYSTAL SPRINGS CREEK	RND	СМР	6
LC1	ALDRICH RD	0.17 MI SOUTH OF WEST AXTON RD	DEER CREEK	RND	СМР	10
LC11	NORTHWEST RD	0.17 MI SOUTH OF WEST AXTON RD	DEER CREEK	RND	СМР	7
LC41	CLARKSON RD	0.37 MI WEST OF NORTHWEST RD	UNKNOWN	RND	CONC	5
LC40	CLARKSON RD	0.16 MI WEST OF NORTHWEST RD	UNKNOWN	RND	CONC	5
LC42	AXTON RD	JUST EAST OF FERNDALE CITY LIMITS	UNKNOWN	RND	CONC	6
LC418	KWINA RD	0.27 MI WEST OF HAXTON RD	UNKNOWN	вох	CONC	5X7
LC417	HAXTON WAY	0.5 MI SOUTH OF RED RIVER	UNKNOWN	RND	CON	5
LC417 LC413	IMHOF RD	100' NORTH OF SLATER RD	UNKNOWN	RND	CMP	8
LC408 &	SLATER RD	0.33 MI EAST OF BRIDGE			CMP	10
LC409		512)	TENNANT CREEK	RND		6
LC16 LC31	HAM RD ARNIE RD	0.12 MI SOUTH OF ARNIE 250' WEST OF HAM RD	UNKNOWN	SQSH RND	CMP CMP	6
LC33	BIRCH BAY LYNDEN RD	JUST EAST OF HAM RD	CALIFORNIA CREEK	SQSH	CMP	12
LC18	HAM RD	0.62 MI SOUTH OF BIRCH BAY LYNDEN RD	UNKNOWN	RND	CMP	5
LC17	HAM RD	0.71 MI SOUTH OF BIRCH BAY LYNDEN RD	TARTE CREEK	RND	СМР	7
LC12	NORTHWEST RD	0.52 MI SOUTH OF WEST WISER LAKE RD	COUGAR CREEK	RND	СМР	7
LC39	WEST BADGER RD	AT GLENDALE RD	UNKNOWN	RND	CONC	5
LC24	LOOMIS TRAIL RD	0.23 MI WEST OF WEIDCAMP RD	UNKNOWN	RND	CONC	6
LC22	BIRCH BAY LYNDEN RD	0.12 MI EAST OF BOB HALL RD	UNKNOWN	RND	CONC	6
LC10	STEIN RD	0.62 MI NORTH OF BIRCH BAY LYNDEN RD	UNKNOWN	RND	СМР	5
LC3	CUSTER SCHOOL RD	0.93 MI NORTH OF BIRCH BAY LYNDEN RD	UNKNOWN	RND	СМР	9
LC20	LOOMIS TRAIL RD	0.32 MI WEST OF PORTAL WAY	UNKNOWN	RND	CONC	6
LC27	PORTAL WAY	0.17 MI NORTH OF ARNIE	UNKNOWN	вох	CONC	12X6

Culvert ID No.	Road Name	Location	Stream Name	Shape	Material	Diameter
LC26	PORTAL WAY	0.11 MI NORTH OF MAIN	UNKNOWN	BOX	CONC	5X5
LC30	FOX RD	0.28 MI EAST OF VISTA	UNKNOWN	RND	CMP	6
		0.40 MI NORTH OF				7
LC13	VISTA DR	GRANDVIEW	UNKNOWN	RND	CMP	,
		0.17 MI SOUTH OF	SCHNEIDER			5
LC43	ENTERPRISE RD	WILLEY'S LAKE RD	CREEK	RND	CMP	
LC402	NORTHWEST RD	SOUTH OF SLATER RD	BEAR CREEK	SQSH	CMP	16
			SOUTH FORK			11
LC613	HENDERSON RD	0.10 MI EAST OF Y RD	ANDERSON CREEK	RND	CMP	11
LC602	KELLY RD			RND		6
		AT SAND RD	UNKNOWN		CMP	6
LC246	VAN DYKE RD	360' WEST OF THEIL RD 280' SOUTH OF VAN DYKE	ELDER DITCH	RND	CONC	O
LC250	THEIL RD	RD	SCOTT DITCH	RND	CONC	6
LCZSO	ITILILIO	0.35 MI NORTH OF VAN	SCOTT DITCH	KIND	CONC	
LC245	THEIL RD	DYKE RD	SCOTT DITCH	вох	CONC	6X5
		0.57 MI NORTH OF VAN				CVE
LC213	NOON RD	DYKE RD	SCOTT DITCH	вох	CONC	6X5
		0.35 MI NORTH OF VAN				12
LC248	NOLTE RD	DYKE RD	SCOTT DITCH	RND	CMP	12
		0.48 MI NORTH OF POLE				6
LC212	NOON RD	RD	UNKNOWN	RND	CMP	
LC214	CTARRY DD	0.61 MILES NORTH OF E	CTARRY CREEK	DND	CNAD	11
-	STARRY RD	SMITH RD	STARRY CREEK	RND	CMP	12
LC214B	STARRY RD	NORTH OF E SMITH RD 0.14 MI SOUTH OF E	UNKNOWN	SQSH	CMP	12
LC210	EAST RD	AXTON RD	DEER CREEK	RND	CMP	5
10210	LASTIND	0.18 MI SOUTH OF	DELIN CINEEN	KND	CIVII	
LC48	OLSON RD	DOUGLAS RD	UNKNOWN	RND	CONC	5
		0.33 MI SOUTH OF				_
LC49	CHURCH RD	DOUGLAS RD	SCHELL CREEK	RND	CONC	5
		0.99 MI EAST OF HAMMER				9
LC236	PANGBORN RD	RD	SQUAW CREEK	SQSH	CMP	9
	CLEARBROOK	0.22 MI EAST OF VAN				15
LC225	RD	BUREN RD	JOHNSON CREEK	RND	CMP	
1.022.6	CLEARBROOK	0.00.041.04567.05.1111.00	CLIN 4.4.C. D.V. (E.D.	2015	00110	6
LC226	RD	0.23 MI WEST OF HILL RD.	SUMAS RIVER	RND	CONC	
LC232	HILL RD	0.30 MI NORTH OF CLEARBROOK RD	SUMAS RIVER	RND	CMP	7
LCZ3Z	THELKU	0.51 MI EAST OF	JOINING MIVEN	MIND	CIVIF	
LC234	JONES RD	CONCHMAN RD	UNKNOWN	RND	CMP	5
LC233	JONES RD	1 MI EAST OF NIMS RD	SAAR CREEK	RND	CMP	6
	75.125 (15	375' NORTH OF ROCK	S. S. H. GILLER		2.711	
LC235	NIMS RD	ROAD	SAAR CREEK	RND	CMP	8

Culvert ID No.	Road Name	Location	Stream Name	Shape	Material	Diameter
LC242	ROCK RD	285' WEST OF NIMS RD	SAAR CREEK	RND	CMP	8
LC241	ROCK RD	350' EAST OF HILLVIEW RD	ARNOLD SLOUGH	SQSH	CMP	5
		1.02 MI SOUTH OF BLACK				Г
LC201	SILVER LAKE RD	MOUNTIAN RD	MAPLE CREEK	RND	CONC	5
			CARPENTER			5
LC624	LINDQUIST RD	0.1 MI NORTHEST OF Y RD	CREEK	RND	CONC	J
	NORTHSHORE		CARPENTER			5
LC625	RD	0.14 MI SOUTH OF Y RD	CREEK	RND	CONC	5
		0.10 MI SOUTHEAST OF	CARPENTER			5
LC617	Y ROAD	NORTHSHORE RD	CREEK	RND	CONC	5
		1 MI NORTH OF PACIFIC				5
LC642	MANLEY RD	RD	BARNES CREEK	RND	CONC	J
	VALLEY VIEW					7
LC38	RD	0.29 MI SOUTH OF MCGEE	UNKNOWN	RND	CMP	,
		0.15 MI WEST OF 34TH				5
LC8	HAYNIE RD	AVE	UNKNOWN	RND	CONC	J
		0.10 MI SOUTH OF HAYNIE				5
LC4	GILES RD	RD	UNKNOWN	RND	CMP	J
LC21	ROGER RD	SOUTH OF HOIER RD	UNKNOWN	RND	CONC	6
		0.15 MI EAST OF HARVEY				
LC9	HOIER RD	RD	UNKNOWN	RND	CONC	6
		0.15 MI NORTH OF SWEET				F
LC7	HARVEY RD	RD	SPOONER CREEK	RND	CMP	5
		0.2 MI WEST OF HARVEY				
LC37	SWEET RD	RD	UNKNOWN	RND	CMP	6
		0.5 MI SOUTH OF BAY				ovo
LC28	KICKERVILLE RD	ROAD	TERRELL CREEK	BOX	CON	8X8
		0.39 MI EAST OF				
LC45	BROWN RD	KICKERVILLE RD	TERRELL CREEK	RND	CONC	6
		234' WEST OF JACKSON				FVF
LC44	BROWN RD	RD.	UNKNOWN	BOX	CONC	5X5
		0.33 MI SOUTH OF				12
LC47	NORTH STAR RD	ALDERGROVE RD	UNKNOWN	RND	CMP	13
		0.46 MI SOUTH OF H	NORTH FORK			6
LC35	SUNRISE RD	STREET RD	DAKOTA CREEK	RND	CONC	6
		0.13 MI SOUTH OF H				6
LC36	SUNRISE RD	STREET RD	UNKNOWN	RND	CMP	6
		0.22 MI WEST OF SUNRISE				6.5
LC5	H STREET RD	RD	UNKNOWN	RND	CMP	6.5
		0.38 MI WEST OF SUNRISE				11
LC6	H STREET RD	RD	UNKNOWN	RND	CMP	11
		0.15 MI EAST OF DELTA	NORTH FORK			1.4
LC2	BURK RD	LINE RD	DAKOTA CREEK	RND	CMP	14
LC29	ZELL RD	AT WILLEY'S LAKE ROAD	UNKNOWN	RND	CMP	6

Culvert ID No.	Road Name	Location	Stream Name	Shape	Material	Diameter
LC34	LOOMIS TRAIL RD	JUST WEST OF I-5	UNKNOWN	RND	СМР	6
LC32	ARNIE RD	0.3 MI EAST OF VALLEY VIEW RD	UNKNOWN	вох	CONC	8X5
LC25	PORTAL WAY	280' SOUTH OF FARIS (THE SOUGH LEG OF FARIS)	UNKNOWN	вох	CONC	6X5
LC50	UNICH RD	0.17 MI EAST OF BARR RD	JORDAN CREEK	вох	CONC	6X4
LC414	LAMPMAN RD	0.20 MI EAST OF HAXTON WAY	UNKNOWN	RND	CONC	5
LC412	ELDER RD	0.2 MI NORTH OF SLATER RD	JORDAN CREEK	RND	СМР	12
LC416	NORTH RED RIVER RD	0.66 MI WEST OF HILLAIRE RD	JORDAN CREEK	RND	СМР	9
LC415	NORTH RED RIVER RD	0.74 MI WEST OF HILLAIRE RD	UNKNOWN	RND	СМР	5
LC637	E SMITH RD	0.77 MI EAST OF SR 542	UNKNOWN	RND	CONC	5
LC204	HILLARD RD	175' SOUTH OF DEMING RD	UNKNOWN	RND	СМР	5
LC612	LINNELL RD	0.25 MI NORTH OF POTTER RD	UNKNOWN	RND	СМР	6
LC603	NELSON RD	0.50 MI SOUTH OF POTTER RD	UNKNOWN	RND	СМР	8
LC608	CLIPPER RD	0.54 MI SOUTH OF STRAND RD	UNKNOWN	вох	CONC	6X4
LC609	CLIPPER RD	0.14 MI SOUTH OF STRAND RD	TINGLING CREEK	вох	CONC	6X4
LC604	STRAND RD	0.52 MI EAST OF SR 9	TINGLING CREEK	BOX	CONC	6X4
LC605	TRUCK RD	0.14 MI EASTERLY OF DEAL RD	UNKNOWN	RND	CONC	5
LC638	PARK RD	1.18 MI EAST OF BLUE CANYON RD	UNKNOWN	RND	СМР	6
LC644	PARK RD	0.38 MI EAST OF BLUE CANYON RD	UNKNOWN	вох	CONC	8X4
LC620	BLUE CANYON RD	1 MILE FROM PARK RD	UNKNOWN	RND	СМР	5
LC619	BLUE CANYON RD	0.62 MI FROM PARK RD	BLUE CONYON CREEK	RND	СМР	5
LC618	RAINBOW DR	BETWEEN BROOK AND CEDAR	SILVER CREEK	RND	СМР	6
LC601	GLENHAVEN	BETWEEN RAINBOW RD AND LAKESIDE DR	SILVER CREEK	вох	CONC	8X3
LC631	SAMISH WAY	0.64 MI NORTHWEST OF MANLEY RD	CHUCKANUT CREEK	вох	CONC	8X8

Culvert ID No.	Road Name	Location	Stream Name	Shape	Material	Diameter
LC630	SAMISH WAY	0.46 MI NORTHWEST OF MANLEY RD	BEAR CREEK	RND	CONC	5
LC632	SAMISH WAY	500' EAST OF YEW STREET RD	UNKNOWN	RND	CONC	5
LC405	LANGE RD	0.22 MI EAST OF WASHKE RD	ANDREASEN DITCH	RND	CONC	9
LC407	WASHKE RD	350' NORTH OF LANGE RD	ANDREASEN DITCH	RND	СМР	5
LC639	EAST LAKE SAMISH DR	0.24 MI NORTH OF CEDAR ACRES	BARNES CREEK	вох	CONC	6X8
LC640	NORH LAKE SAMISH	0.11 MI WEST OF EAST LAKE SAMISH	FINNEY CREEK	RND	CONC	6
LC641	ROY RD	0.53 MI WEST OF AXELSON	UNKNOWN	вох	CONC	4X6
LC626 & LC627	OLD SAMISH RD	0.55 MI WEST OF LAKE SAMISH DR	UNKNOWN	RND	CONC	5
LC628 & LC629	OLD SAMISH RD	0.73 MI WEST OF FALLS DR	CHUCKANUT CREEK	RND	СМР	6
LC228	GOODWIN RD	0.32 MI NORTH OF SOUTH PASS RD	GOLD CREEK	вох	CONC	7X3
LC227	GOODWIN RD	0.07 MI SOUTH OF SORENSON RD	BRECKENRIDGE CREEK	RND	CMP	10
LC222	LINDSAY RD	67' WEST OF TELEGRAPH	KINNEY CREEK	RND	CMP	8
LC223	TELEGRAPH RD	0.10 MI SOUTH OF LINDSAY RD	KINNEY CREEK	RND	CMP	8
LC24	SORRENSON RD	0.20 MI EAST OF TELEGRAPH RD	KINNEY CREEK	RND	CMP	8
		0.32 MI NORTH OF	BRECKENRIDGE			8X10
LC237 LC238	SOUTH PASS RD	SEALUND RD	CREEK	BOX	CONC	3X6
	MACK RD	100' FROM SR 9 0.13 MI NORTH OF MACK	UNKNOWN	BOX	CONC	5
LC240	OAT COLES RD	RD 0.37 MI EAST OF OAT	UNKNOWN	RND	СМР	6
LC239	MASSEY RD	COLES RD	GOODWIN CREEK	RND	CMP	
LC229	GOODWIN RD	AT MASSEY RD		RND	CONC	5
LC230	GOODWIN RD	AT GILMORE RD	POWER CREEK	RND	CMP	10
LC231	GOODWIN RD	0.38 MI NORTH OF HOPEWELL RD	DALE CREEK	RND	СМР	6
LC221	LINDSAY RD	60' WEST OF VAN BUREN RD	JOHNSON CREEK	RND	СМР	5
LC220	LINDSAY RD	0.22 MI WEST OF VAN BUREN RD	SUMAS RIVER	RND	СМР	5
LC243	VAN BUREN	0.12 MI NORTH OF HAMPTON RD	SUMAS RIVER	RND	СМР	5

Culvert ID No.	Road Name	Location	Stream Name	Shape	Material	Diameter
LC247	HAMPTON RD	45' WEST OF VAN BUREN	JOHNSON CREEK	RND	CONC	7
LC244	STICKNEY ISLAND RD	0.12 MI SOUTH OF TIMON RD	MORMON DITCH	RND	СМР	9
LC249	NORTHWOOD RD	0.25 MI NORTH OF HAMPTON RD	KAMM SLOUGH	RND	CONC	5
LC215	ASSINK RD	1 MI NORTH OF PANGBORN RD	FISHTRAP CREEK	RND	CMP	7.5
			FISHTRAP CREEK			6X3
LC219	PANGBORN RD	20' EAST OF BENDER RD	TRIB	BOX	CONC	CV2
LC218	PANGBORN RD	AT BENSON RD	FISHTRAP CREEK	BOX	CONC	6X3
LC216	PRARIE RD	WEST OF DOUBLE DITCH RD	DOUBLE DITCH	ВОХ	CONC	6X4
LC217	PRARIE RD	EAST OF DOUBLE DITCH RD	DOUBLE DITCH	вох	CON	6X4
LC23	H STREET RD	AT JACKMAN RD	JACKMAN DITCH	RND	CMP	6
LC604B	STRAND RD	0.46 MI EAST OF SR 9	UNKNOWN	RND	CMP	5
LC124	SAXON RD	0.2 MI EST OF SR9	UNKNOWN	RND	CMP	4
LC1094	BLUE CANYON RD		UNKNOWN	RND	CONC	4
LC2512	EAST LAKE SAMISH	0.1 MILES FROM CEDAR ACRES	UNKNOWN	RND	СМР	4.6
LC123	ROTHENBUHLER RD		UNKNOWN	RND	СМР	4
LC2137	PARK ROAD		UNKNOWN	RND	CONC	4
LC1240	PARK ROAD		UNKNOWN	RND	CONC	4
LC2285	PARK ROAD		UNKNOWN	RND	CONC	4
LC2142	PARK ROAD		UNKNOWN	RND	CONC	4
LC2143	PARK ROAD	1.5 MILES E. OF SOUTH BAY DRIVE	UNKNOWN	RND	CONC	4.5
LC219	INNIS CREEK ROAD		INNIS CREEK	RND		4
LC129	SAXON ROAD	AT FISH HATCHERY OUTFLOW	UNKNOWN	RND	СМР	4
LC154	NORTH FORK ROAD	2.1 MILE N. OF MOSQUITO LAKE ROAD	UNKNOWN	RND	CONC	4.5
LC1515	GOODWIN ROAD	50.0 FT. NORTH OF COBRANT ROAD	GOODWIN CREEK	RND	CONC	4
LC2541	ROY ROAD	0.2 MILES W. OF AXELSON ROAD	UNKNOWN	RND	CONC	4
LC53	SILVER LAKE ROAD		UNKNOWN	RND	CONC	4
LC27	SILVER LAKE ROAD	100-FT. BEFORE 9900 SILVER LAKE ROAD	UNKNOWN	RND	CONC	4
LC1624	OCEAN ROAD	0.15 MILES FROM HOPEWELL ROAD	HOFF CREEK	RND	СМР	4

Culvert ID No.	Road Name	Location	Stream Name	Shape	Material	Diameter
LC-CENTRAL	CENTRAL ROAD	BETWEEN NOON AND HANNEGAN ROAD	UNKNOWN	RND	СМР	6
20 0211111112	EVERSON	250-FT SOUTH OF KELLY	ommorn.	11110	O.VII	_
LC1900	GOSHEN ROAD	ROAD	MCCORMICK CR	RND	CONC	4
		0.5 MILES E. OF STATE				4
LC201	Y ROAD	ROUTE 542	UNKNOWN	RND	CONC	4
LC287	ALDRICH ROAD		DEER CREEK	RND	CONC	4
		JUST SOUTH OF SMITH				4
LC94	SAND ROAD	ROAD INTERSECTION	UNKNOWN	RND	CONC	
	VAN WYCK	JUST WEST OF POWER				4
LC1878	ROAD	LINES	BAKER CREEK	RND	CONC	
1.633.40	MATCHELL BOAD	NEXT TO HIGHSCHOOL	LINUKNIONAKNI	DND	CNAD	4
LC3248	MITCHELL ROAD	BASEBALL FIELD	UNKNOWN	RND	CMP	4
LC192	SAND ROAD	NORTH OF SMITH ROAD	UNKNOWN	RND	CONC	4
LC1976	BAKERVIEW ROAD	200-FT WEST OF DEWEY ROAD	TOAD CREEK	RND	CMP	4
101976	BAKERVIEW	ROAD	TOAD CREEK	KIND	CIVIP	
LC1977	ROAD		TOAD CREEK	RND	CMP	4
LCISTT	ROAD	BETWEEN 5901 AND 5904	TOND CHEEK	TAIVE	CIVII	
LC663	NOON ROAD	NOON ROAD	SHUKSAN CREEK	RND	CMP	4
	EVERSON	0.3 MILES NORTH OF E.				
LC430	GOSHEN ROAD	SMITH ROAD	TEN MILE CREEK	RND	CMP	4
	EAST AXTON					4
LC333	ROAD		DEER CREEK	RND	CONC	4
	PACIFIC					4X4
LC2372	HIGHWAY		UNKNOWN	BOX	CONC	.,
1.004.06	FERNDALE	JUST SOUTH OF		2412	61.45	4
LC3106	ROAD	NOOKSACK LEVEE	UNKNOWN	RND	CMP	4.5
LC2500	DEAL ROAD	0.0.1411.50.51.05	UNKNOWN	RND	CONC	4.5
1.02106	HAMPTON	0.2 MILES EAST OF	MODMON DITCH	DND	CONC	4.5
LC2196	ROAD	NORTHWOOD ROAD	MORMON DITCH	RND	CONC	4
LC2293	RURAL AVENUE	WEST OF BANGROST BOAR	UNKNOWN	RND	CONC	4
LC2043	MARINE DRIVE	WEST OF BANCROFT ROAD	AIRPORT CREEK	RND	CONC	4
LC2927	ELDER ROAD	NORTH OF SLATER ROAD	JORDAN CREEK	RND	CONC	4
LC670	NOON ROAD	0.5 MILES NORTH OF POLE ROAD	UNKNOWN	RND	СМР	4
		0.2 MILES SOUTH OF VAN	E. FORK ELDER			1
LC2238	HOLZ ROAD	DYKE ROAD	CREEK	RND	CONC	4
	LAKE					
	WHATCOM					4
LC2495	BOULEVARD		UNKNOWN	RND	CONC	
	LAKE	200 57 1100117 07 07 17				_
162462	WHATCOM	200-FT NORHT OF SOUTH	LINUANOVAAN	DVID	CNAD	4
LC2463	BOULEVARD	BAY ROAD	UNKNOWN	RND	CMP	

Culvert ID No.	Road Name	Location	Stream Name	Shape	Material	Diameter
	SOUTH BAY	JUST EAST OF ADRESS				4
LC2564	DRIVE	3433	UNKNOWN	RND	CONC	4
	LAKE					
	WHATCOM	AT INTERSECTION OF				4
LC2488	BOULEVARD	SOUTHERN COURT ROAD	UNKNOWN	RND	CONC	
	WEST POLE	10-FT WEST OF ALDRICH				4
LC2314	ROAD	ROAD	UNKNOWN	RND	CONC	•
		1.2 MILES NORTH OF				
1.0270	41 001011 0040	NORTHWEST AND		2012	00110	4
LC278	ALDRICH ROAD	ALDRICH INTERSECTION	UNKNOWN	RND	CONC	
1.6306	AL DDICH BOAD	300-FT SOUTH OF POLE	LINUALOVAANI	DND	CONC	4
LC296	ALDRICH ROAD	ROAD 10-FT NORTH OF BADGER	UNKNOWN	RND	CONC	
LC363	IACKNAAN BOAD	RD INTERSECTION	UNKNOWN	DND	CONC	4.5
LC303	JACKMAN ROAD	10-FT EAST OF HANNEGAN	UNKNOVIN	RND	CONC	
LC2052	ABBOT ROAD	ROAD	UNKNOWN	RND	CONC	4
LC2032	PANGBORN	10-FT EAST OF DEPOT	UNKNOVIN	KIND	CONC	
LC1266	ROAD	ROAD	UNKNOWN	RND	CONC	4
101200	VAN BUREN	NORTH OF 9007 VAN	ONKINOVIN	KND	CONC	
LC1785	ROAD	BUREN ROAD	UNKNOWN	RND	CONC	4
201703	VAN BUREN	NORTH OF 9007 VAN	OTTRICOTT	MILE	20112	
LC1786	ROAD	BUREN ROAD	UNKNOWN	RND	CONC	4
	WEST BADGER					_
LC1609	ROAD	AT WEIDKAMP ROAD	UNKNOWN	RND	CONC	4
	MOUNTAIN	500-FT EAST OF NORTH				4
LC2102	VIEW ROAD	STAR ROAD	UNKNOWN	RND	CONC	4
		0.3 MILES NORTH OF				4
LC2882	BARR ROAD	UNICK ROAD	JORDAN CREEK	RND	CONC	4
	NORTHWEST	50 FT NORTH OF STRIDER				4
LC682	DRIVE	ENTRANCE	BEAR CREEK	RND	CONC	7
	NORTHWEST					4
LC683	DRIVE		BEAR CREEK	RND	CONC	7
	WEST BADGER	NEAR GLENDALE ROAD	BERTRAND CREEK			4
LC1605	ROAD	INTERSECTION	TRIB	RND	CONC	
	DELTA LINE	250 FT NORTH OF WEST				4
LC550	ROAD	BADGER ROAD	UNKNOWN	RND	CONC	
1.0500	LIAVAUE DOAD	100 FT EAST OF STEIN	LINUALOVAZA	DNID	CONC	4
LC598	HAYNIE ROAD	ROAD	UNKNOWN	RND	CONC	
LC1360	VALLEY VIEW	NODTH OF ADMIC DOAD	LINIKNIONANI	סאים	CNAD	4
	ROAD	NORTH OF ARNIE ROAD	UNKNOWN	RND	CMP	Λ
LC1378	CREASY ROAD	NEAR 3083 CREASY ROAD	UNKNOWN	RND	CMP	4
10015	VICTA DOAD	NEAR FOX ROAD	LINIKNIOVANI	סאים	CNAD	4
LC915	VISTA ROAD	INTERSECTION O 2 MILES WEST OF VALLEY	UNKNOWN	RND	CMP	
LC974	BAY ROAD	0.3 MILES WEST OF VALLEY VIEW ROAD	CAMPBELL CREEK	RND	CONC	4
LCJ/4	DATINUAD	VIEW NUAD	CAIVIF DELL CREEK	NND	CONC	

Culvert ID No.	Road Name	Location	Stream Name	Shape	Material	Diameter
	ALDERGROVE	0.8 MILES WEST OF NORTH				5
LC2873	ROAD	STAR ROAD	TERRELL CREEK	RND	CMP	J
	KICKERVILLE	0.1 MILES SOUTH OF				4.5
LC1306	ROAD	LOOMIS TRAIL ROAD	UNKNOWN	RND	CONC	4.5
		0.2 MILES EAST OF GILES				4
LC619	MCGEE ROAD	ROAD	UNKNOWN	RND	CONC	4
		100 FT SOUTH OF				4
LC2623	LEESIDE DRIVE	ALDERSON ROAD	UNKNOWN	RND	CONC	4
	LOOMIS TRAIL	0.4 MILES WEST OF				4
LC1028	ROAD	PORTAL WAY	UNKNOWN	RND	CONC	4
	NORTH LAKE	500 FT SOUTH OF SHELL				9
LC-SAMISH	SAMISH DRIVE	STATION	UNKNOWN	BOX	CONC	9
		0.5 MILES SOUTH OF BBL				4.5
LC936	HAM ROAD	ROAD	UNKNOWN	RND	CONC	4.5
		160 FT SOUTH OF WEST				4X3
LC1292	PORTAL WAY	LOOMIS TRAIL ROAD	UNKNOWN	BOX	CONC	4//3
		0.66 MILES NORTH OF				4
LC1289	PORTAL WAY	WEST LOOMIS TRAIL ROAD	UNKNOWN	BOX	CONC	4
		200 FT SOUTH OF H				4.5
LC1567	SUNRISE ROAD	STREET ROAD	UNKNOWN	RND	CMP	4.3
		300 FT EAST OF HARVEY				4.5
LC628	PIPELINE ROAD	ROAD	SPOONER CREEK	RND	CMP	4.5