## BEFORE THE WHATCOM COUNTY COUNCIL

T	N THE MATTER OF VACATION OF THE COUNTY ROAD KNOWN AS ORTON ROAD	) ) PETITION FOR VACATION	
	OF PLATTED ROAD		
P	etitioned for by:	)	(RCW 58.17 AND 36.87)
_	TY OF BELLINGHAM / MARK AND KATHY SALISBURY	)	
et	t.al.	)	
JC	ON AND AUBREY KORNELIS, TRACY DRURY, PORT OF BELLINGHAN	I, DANA AND DIANA J	OHNSON and FRANK AND PATRICIA IMHOF
si; th sta	ursuant to Whatcom County Ordinance No. 1-72, date gning attached petition, which bears signatures and project vicinity of said road, request vacation of the county attements below:  Petitioners are residents of Whatcom County and over the county and over the county attempts are residents of Whatcom County and over the county and over the county are residents of Whatcom County and over the county are residents of Whatcom County and over the county are residents.	operty descriptio road hereinafter	ns of five land owners residing in described, and agree with the
1.	sought to be vacated.  Yes. The City of Bellingham owns the property to the south and, Mark ar		
MA	The road sought to be vacated is legally described as LL THAT PORTION OF HORTON ROAD AS DEDICATED ON BAKERVIE BRUARY 26, 1938, AND RECORDED IN VOLUME 7 OF PLATS, PAGES ORE PARTICULARLY DESCRIBED AS FOLLOWS: ALL THAT PORTION ARGIN OF BOXWOOD ROAD, AS DEDICATED ON SAID BAKERVIEW A F, SAID BAKERVIEW ADDITION PLAT. SITUATE IN WHATCOM COUNT	EW ADDITION TO THE S 40 THROUGH 45, R N OF SAID HORTON F ADDITION PLAT AND	OAD LYING BETWEEN THE EAST RIGHT OF WAY THE EAST LINE OF BLOCKS 86 AND 87 EXTENDED
3. was con: 4.	The pertinent facts in support of this petition are: the specified. It traverses extensive wetlands and crosses Bear Creek. The struction of the right of way would be difficult.  The road to be vacated is useless as a part of the Cou		
	vacation and abandonment. The right of way is not presently of	constructed and its vac	ation will allow the City to add property to its wetland
	Petitioners will pay all costs and expenses incurred by proceedings pertaining to this petition.  The City of Bellingham will pay the costs and expenses for the vacation.	by the Count in e	nerships.
6.	A bond in the penal sum of \$790.00, payable to Whate Yes it does.	atcom County Tr	easurer, accompanies this petition.
7.	The application fee accompanies this petition. Yes it does.		
he	WHEREFORE, petitioners request the County R aring take place on this report, and that an order be en		
	CONTACT PERSON:	.1	
	Analiese Burns (COB Natural Resources - Habitat and Restoration Manager) Sign Matt Gossett (COB Real Property Manager)	ned this	_day of

Page 1 of 2

Eric Johnston

(COB Public Works Director)

PETITIONERS' NAMES: Property owned by petitioner (part of sec. or name of plat, see (lot), TWP,
(Blk) Range):
CITY OF BELLINGHAM:
Assessor's Parcel Numbers: 380202 209221 0000, 380202 150361 0000,
380202 333346 0000
Legal: Ptn of the NE1/4 of SW 1/4 of Section 2, Township 38, Range 2 East W.M.
and Lots 3-8, in both Blocks 92 and 93 Baker View Addition and Lot A in
Block 92 of Baker View Addition.
Address: 104 W. Magnolia Street, Bellingham, WA 98225
SIGNATURE OF THE MAYOR, SETH FLEETWOOD:

<u>PETITIONERS' NAMES:</u> Property owned by petitioner (part of sec. or name of plat, see (lot), TWP, (Blk) Range):

NWROAD PROPERTIES, LLC:
Assessor's Parcel Number: 380202 065211
Legal: Bakerview Addition to Bellingham Block 87
Address: 4719 Northwest Drive, Bellingham, WA 98226
SIGNATURES OF NWROAD PROPERTIES, LLC:
Mark Salisbury: // Lun / 2/10/2/
Kathy Salisbury:
K. S. In 2/10/21

<u>PETITIONERS' NAMES:</u> Property owned by petitioner (part of sec. or name of plat, see (lot), TWP, (Blk) Range):

JON and AUBREY KORNELIS
Assessor's Parcel Number: 380202 447237 0000
Legal: Bakerview Add to Bellingham - Lots 7-8 BLK 89 DAF-BEAP ON NLY LI
OF BLK 89 634.09 FT WLY OF NELY COR OF BLK 89 - TH SLY 627.30
FT TAP 633.72 FT FR ELY LI OF BLK 89 - TH WLY 331.87 FT TAP 626.60
FT FR NLY LI OF BLK 89 - TH NLY 626.60 FT TAP ON NLY LI OF BLK 89
Address: 4703 Aldrich Road, Bellingham, WA 98226-9683
SIGNATURES OF JON and AUBREY KORNELIS
Ja Wha Culing Koneling
4-13-21

PETITIONERS' NAMES: Property owned by petitioner (part of sec. or name of plat, see (lot), TWP,

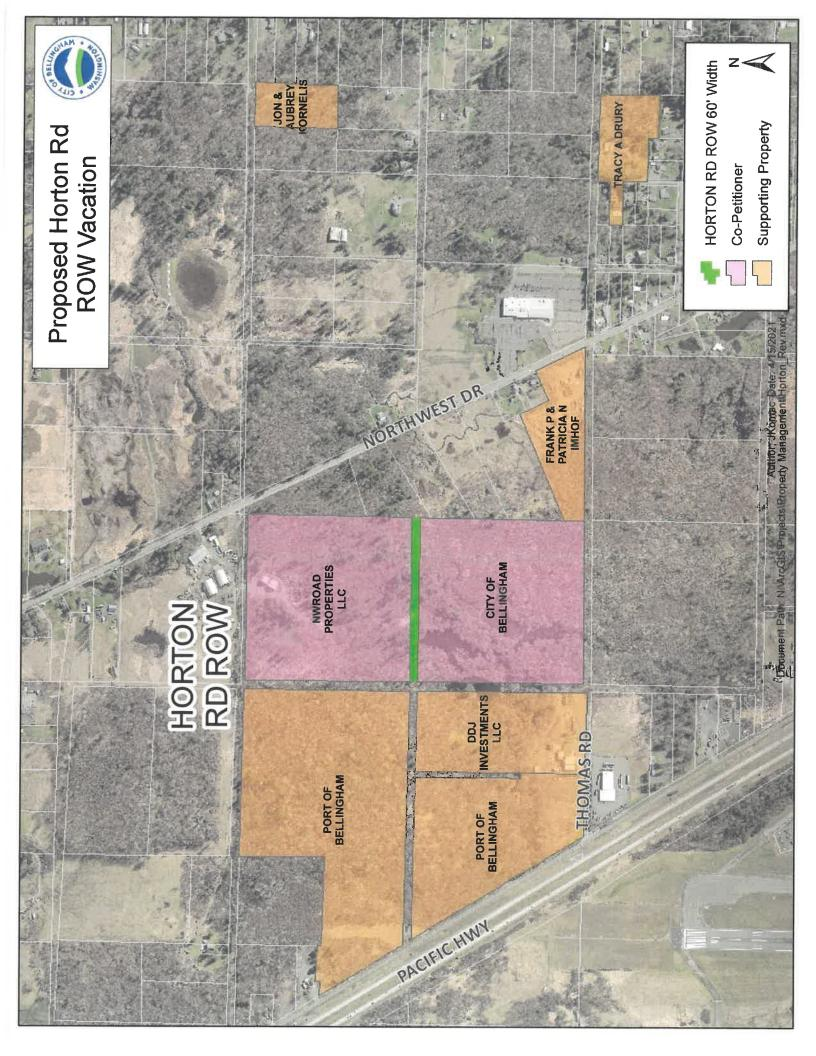
(Blk) Range):				
TRACY DRURY:				
Assessor's Parcel Number: 380211 467546 0000				
Legal: Lot 4 of the Jacobson short Plat as Recorded in Book 10 short Plats,				
Page 36. Section 11, Township 38N, Range 2E				
Address: 592 Trout Lake Drive, Bellingham, WA 98226				
SIGNATURE OF TRACY DRURY:				
La fina				

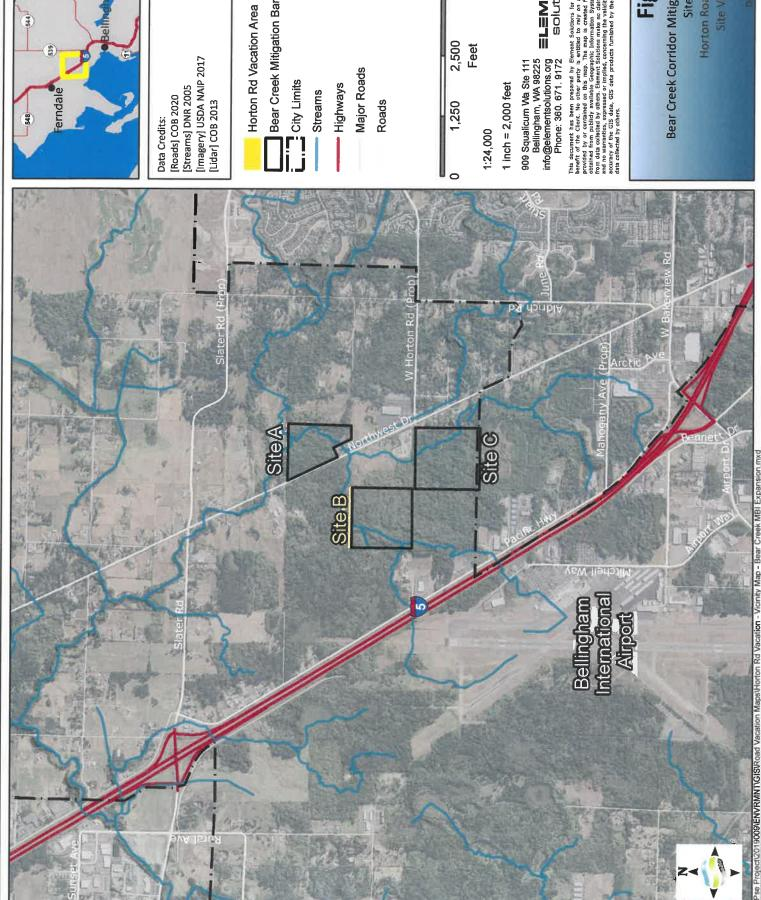
<u>PETITIONERS' NAMES: Property owned by petitioner (part of sec. or name of plat, see (lot), TW (Blk) Range):</u>				
(Bix) Italige).				
(The Port of Bellingham acknowledges notification of the petitioner's intent to seek				
vacation of the county road or portion thereof.)				
PORT OF BELLINGHAM:				
Assessor's Parcel Number: 380203 425205 0000				
Legal: Lease Area 29 Bellingham International Airport General - Specific Binding				
Site Plan as Recorded in Book 1, binding Site Plans, Page 64 - Bakerview				
Addition to Bellingham - All of Lot 10 - that portion of Lot 11, Block 100				
defined as follows - Beginning at a point on the southerly line of Lot 11				
which is 110 feet east of intersection of said southerly line. Section 3,				
Township 38N, Range 2E.				
Address: XXXX Pacific Hwy., Bellingham, WA 98226				
SIGNATURE OF THE PORT OF BELLINGHAM:				
X M fa				
Executive Director, Rob Fix				
Date: 3/3/21				
7,10				

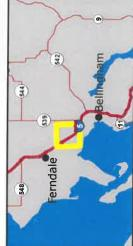
<u>PETITIONERS' NAMES:</u> Property owned by petitioner (part of sec. or name of plat, see (lot), TWP, (Blk) Range):

DDJ INVESTMENTS, LLC (DANA and DIANA JOHNSON):				
Assessor's Pare	cel Number: 380203 500077 0000			
Legal: Bakervie	ew Addition to Bellingham, Lot A, Block 97. Section 3, Township			
38N, Ran	ge 2E.			
Address: 928	Thomas Road, Bellingham, WA 98226			
SIGNATURES	OF DANA and DIANA JOHNSON:			
Lud	Dr Manyon Member 2-1-2021			
O: 1				
Sans	han Manageretheaber 2-1-2021			
4/				

PETITIONERS' NAMES: Property owned by petitioner (part of sec. or name of plat, see (lot), TWP, (Blk) Range): FRANK AND PATRICIA IMHOF: Assessor's Parcel Number: 380202 197020 0000 Legal: The E 1/2 of the SW 1/4, and in the SW 1/4 of the SE 1/4, all in Section 2, Township 38N, Range 2E, lying southwesterly of Northwest Road. Address: 4525 Northwest Drive, Bellingham, WA 98226 SIGNATURES OF FRANK and PATRICIA IMHOF: arricia







[Roads] COB 2020 [Streams] DNR 2005 [Imagery] USDA NAIP 2017 [Lidar] COB 2013

Bear Creek Mitigation Bank Boundary

Major Roads

2,500 Feet

5,000

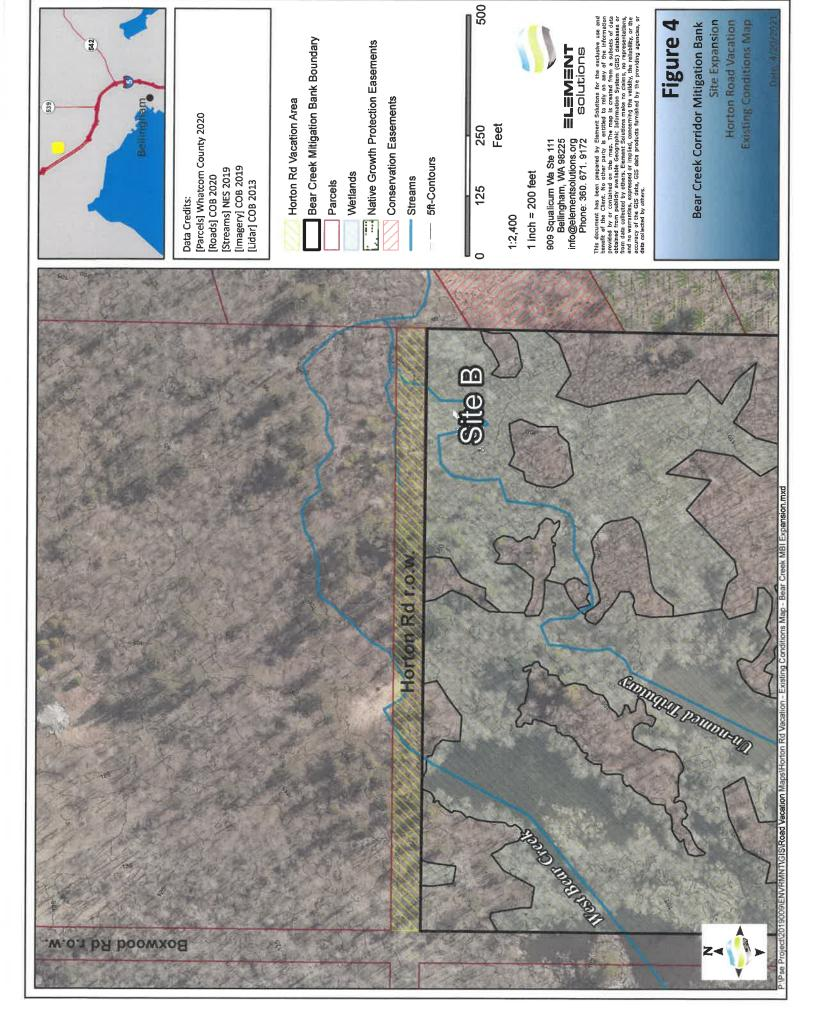
solutions

This obcument has been prepared by Element Solutions for the exclusive use an absent of the Clinar. No other party is entitled to rely on any of the information provided by or contained on this map. The map is creaked from a subsects of darbanes from the provided by or contained on this map. The map is creaked from a subsects of darbaness. For contained from the provider of the provider of the provider of the provider of the providing appendix on representation and no varranties, expressed or implied, concerning the validity, the reliability, or the darbanes contextly of the clist of the providing agencies, and collected by others.

# Figure 3

Site Expansion Bear Creek Corridor Mitigation Bank

Horton Road Vacation Site Vicinity Map





## Pacific Surveying & Engineering, Inc

land surveying • civil engineering • consulting • environmental

909 Squalicum Way #111, Bellingham, WA 98225

Phone 360.671.7387 Facsimile 360.671.4685 Email info@psesurvey.com

#### EXHIBIT 'A'

### **HORTON ROAD VACATION**

ALL THAT PORTION OF HORTON ROAD AS DEDICATED ON BAKERVIEW ADDITION TO THE CITY OF BELLINGHAM, FILED FOR RECORD FEBRUARY 26, 1938, AND RECORDED IN VOLUME 7 OF PLATS, PAGES 40 THROUGH 45, RECORDS OF WHATCOM COUNTY, WASHINGTON, MORE PARTICULARLY DESCRIBED AS FOLLOWS:

ALL THAT PORTION OF SAID HORTON ROAD LYING BETWEEN THE EAST RIGHT OF WAY MARGIN OF BOXWOOD ROAD, AS DEDICATED ON SAID BAKERVIEW ADDITION PLAT AND THE EAST LINE OF BLOCKS 86 AND 87 EXTENDED OF, SAID BAKERVIEW ADDITION PLAT.

SITUATE IN WHATCOM COUNTY, WASHINGTON.

CONTAINING 1.73 ACRES, MORE OR LESS.



