

SECTION 3. JURISTICTION PROFILES AND MITIGATION STRATEGIES - MERIDIAN SCHOOL DISTRICT

MERIDIAN SCHOOL DISTRICT

Kurt Harvill

Assistant Superintendent Contact

214 W Laurel Road **Information** Bellingham, WA 98226

360-318-2153

James Everett, Ed.D

Superintendent **Approving** 214 W Laurel Road **Authority**

Bellingham, WA 98226

360-398-7111

Planning Process

School District will make use of its capabilities, infrastructure, and dedicated population. The School District will implement its mitigation strategy over the next five years primarily through its annual budget process and varying grant application processes.

The Meridian School District reviewed the previous plan to identify new hazards and recent events to inform new measures. We will work in conjunction with those organizations identified under each mitigation measure to initiate the overall mitigation strategy. Each department or office responsible for carrying out the measures will play a role in self-monitoring and evaluating achievement of measures and objectives. Because the School District has no land use or regulatory authority, it must rely heavily on collaboration with neighboring jurisdictions. For example, for density-related issues the School District will work with partners Whatcom County, and the Hazard Mitigation Forum to implement recommendations into the existing Whatcom County Comprehensive Plan. Other measures will be implemented through collaboration with the identified jurisdictions/departments listed under each measure's evaluation.

These efforts fall under a broader implementation strategy that represents a county-wide effort. This strategy must be adaptable to change while being consistent in its delivery.



SECTION 3. JURISTICTION PROFILES AND MITIGATION STRATEGIES – MERIDIAN SCHOOL DISTRICT

Key Contributor List

- Kurt Harvill, Assistant Superintendent
- James Everett, Ed.D, Superintendent
- Joe O'Brien District Technology Director
- Jay Yeager District Maintenance and Facilities Director

The information contained in the Natural Hazards Mitigation Plan update regarding hazards, risks, vulnerability, and potential mitigation is based on the best available science and technology currently available. This information and related data on natural hazards potentially impacting Meridian School District will be used as a tool when the School District updates other plans and programs, such as the following:

- Strategic and Emergency Response Plan
- Damage Assessment Plan

As additional information becomes available from other planning sources that can enhance this Plan, that information will be incorporated through the periodic update process.

Plan Maintenance for the Meridian School District

The mitigation implementation strategy is a three-tiered method that emphasizes localized needs and vulnerabilities while addressing School District and multi-jurisdictional policies and programs. The first tier is implementation through individual citizen level—existing public education programs in the School District. For example, programs at the individual level through safety presentations and evacuation drills. The second is a School District-wide mechanism for implementation comprised of School District employees implementing strategies from the Emergency Programs Office, Construction Management Office, Facilities Management Office, and Computing & Telecommunications through an ambitious building construction and remodel plan. This perhaps offers the greatest opportunity to implement mitigation opportunities. The third tier is a more external and multi-jurisdictional mechanism, the Hazard Mitigation Forum (HMF).

This method ensures that implementation speaks to unique vulnerabilities at the most local level, allows for coordination among and between levels, and promotes collaboration and innovation. Further, it provides a structured system of monitoring implementation. Finally, it is a method that can adapt to the changing vulnerabilities of the School District, the region, and the times.



SECTION 3. JURISTICTION PROFILES AND MITIGATION STRATEGIES -MERIDIAN SCHOOL DISTRICT

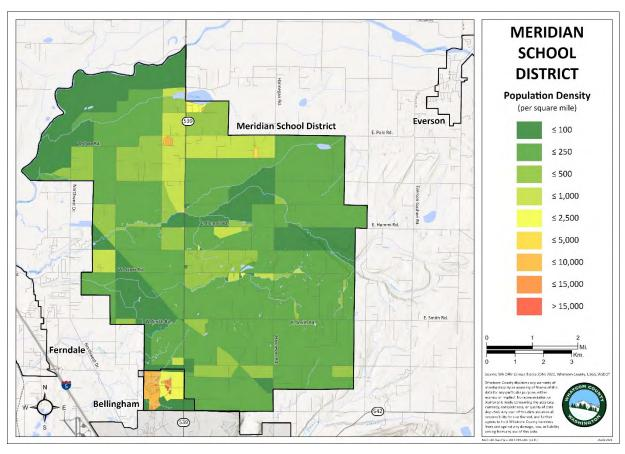
Public Outreach and Education

Program	Yes/No, Year Adopted	Description
Nonprofit organizations or local residents groups focused on hazard mitigation, emergency preparedness, vulnerable populations, etc.	Yes	We teach a fire-science course and have had guests come in to share with classes in the past. We have hosted the WSP drunk driving simulation each 4-6 years.
Ongoing public education or information programs	No Policy; District safety procedures.	We communicate with families and district community members when we are closed or are addressing some need with posting content to our website, Flash Alert system, Student Information System alerts, and robo-calling.
School-related programs for natural hazard safety	Policy 3432, Adopted 2013, Updated 2021	Monthly emergency drills include earthquake, various evacuations, shelter-in-place, and lockdown.
StormReady certification	No	Whatcom is a StormReady County
Firewise Community certification	No	N/A
Public-Private Partnership initiatives addressing disaster-related issues	No	N/A

Overview of Meridian School District, Hazards, and Assets

Geography of the Meridian School District

Meridian School District Students	1800 (2021 estimate)
Meridian School District Staff	250 staff
Total area	38 sq. mi. (within school district)



Washington State Office of Financial Management (OFM) 2020 population and housing estimates for 2010-2020 census block data. This map uses the 2016-2020 average population to show population density per square mile.

Presence of Hazards and their Impacts in the Meridian School District

The main hazards of concern are severe storms and earthquakes. As recently as November 2013, the Meridian School District High School sustained severe cold and wind, resulting in a burst sprinkler head and resulting flood. The damage has been repaired. Another burst pipe, power loss, barn door was blown off and replaced, roofing blown off by wind to the Performing Arts building during winter of 2020. The damage inflicted is a reminder of why proactive steps should be taken to mitigate future natural hazard events.



SECTION 3. JURISTICTION PROFILES AND MITIGATION STRATEGIES – MERIDIAN SCHOOL DISTRICT

While enrollment has increased slightly in the past five years, we have not seen an impact to the context of natural hazards in the district. We are currently bringing in eight (8) portables to three sites in the district (three at Meridian Middle School, four at Irene Reither Elementary School, and one to the MP3 campus). There have been no changes other than an increase enrollment and the installation of additional portables (as noted above) during the summer of 2021.

In the table below is a list of the major hazards that effect Whatcom County. The second column provides the percentage of Meridian School Districts' total area that is exposed to each hazard. The third column indicates the severity of anticipated impacts to community function, considering the credible worst-case hazard scenario. Severity of anticipated impacts considers effects on basic community function such as shelter, transportation, utilities, commerce, industry, agriculture, education, health, recreation, and cultural identity. Severity ranges from none to extreme, as shown in the key below the table. Finally, the last column of the table describes where the hazard impacts the community and which services the hazard would most significantly impact.



SECTION 3. JURISTICTION PROFILES AND MITIGATION STRATEGIES -MERIDIAN SCHOOL DISTRICT

	Hazard	% area Exposed	Severity of Anticipated Impacts	Hazard Descriptions
_	Earthquake	97.4%	High	The Meridian School District is prone to earthquake impacts. In particular, according to the Boulder Creek Seismic Scenario, the Meridian School District could receive strong (VI) intensity in the south by the high school and very strong (VII) intensity more north by the middle school.
Geological	Liquefaction	92.81%	High	There are seismically unstable soils throughout the school district.
Geo	Landslide	0.04%	N/A	N/A
	Volcano	7.6%	N/A	N/A
	Tsunami	0%	N/A	N/A
	Mine Hazards	0%	N/A	There are Mine Hazards in north Bellingham, but none are directly below the Meridian schools.
HydrLogi cal	Flooding	6%	Moderate	The Meridian High School, Meridian Parent Partnership Program building, and the Irene Reither Primary School all sit within or near a 100-year floodplain.
Meteorological	Wildfire	64.7%	Moderate	There is a risk of fires spreading to the Meridian schools.
Meteor	Severe Storms	100%	Moderate	The Meridian School District is subject to severe storms year-round.

Severity Scale: **None** = no impact to community function

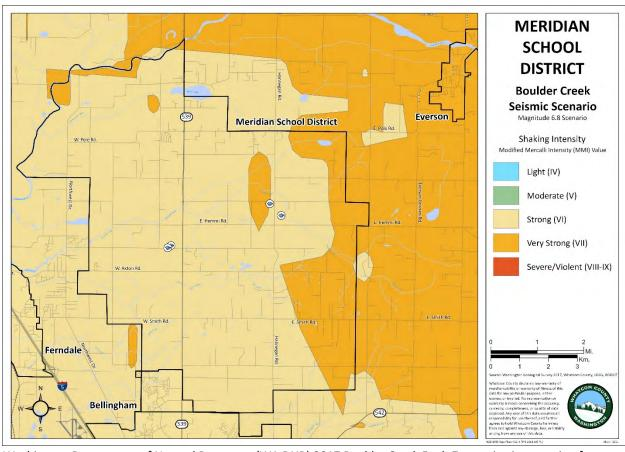
Low = minor degradation of community functions, not widespread **Mod**erate = moderate degradation over multiple weeks or widespread

High =degradation or loss over many weeks, widespread

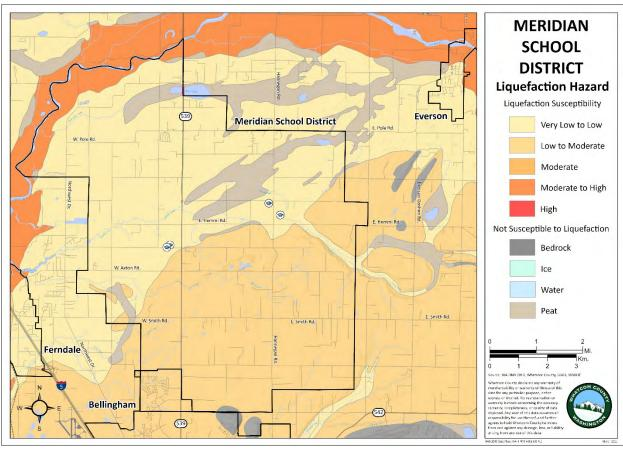
SECTION 3. JURISTICTION PROFILES AND MITIGATION STRATEGIES - MERIDIAN SCHOOL DISTRICT

Natural Hazard Maps

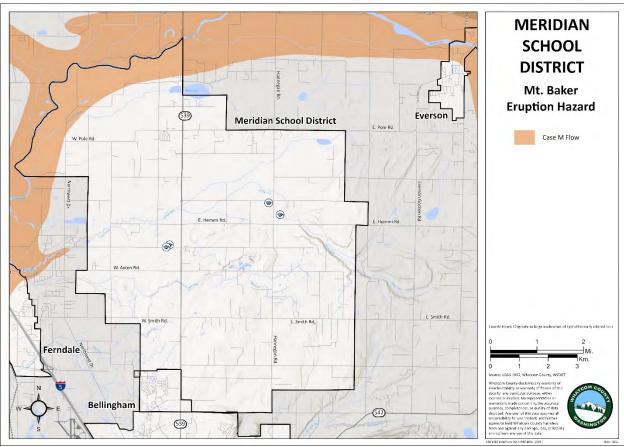
The following figures depict the natural hazards present within the jurisdiction.



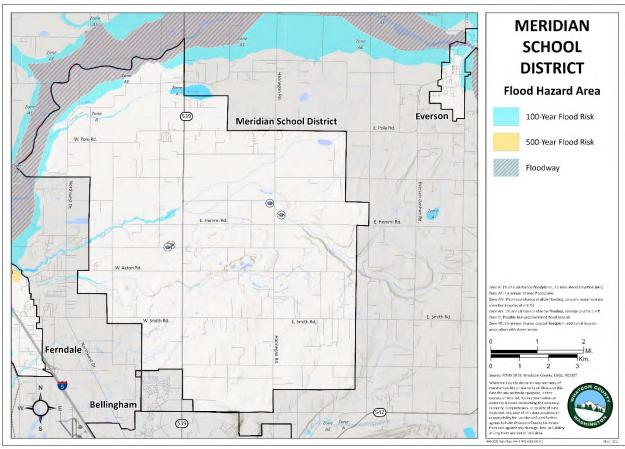
Washington Department of Natural Resources (WA DNR) 2017 Boulder Creek Fault Zone seismic scenario of magnitude 6.8 data. Displays extent and severity of the modeled earthquake in the Modified Mercalli Intensity (MMI) scale.



Washington Department of Natural Resources (WA DNR) 2010 liquefaction susceptibility data. This feature class is part of a geodatabase that contains statewide ground response data for Washington State.

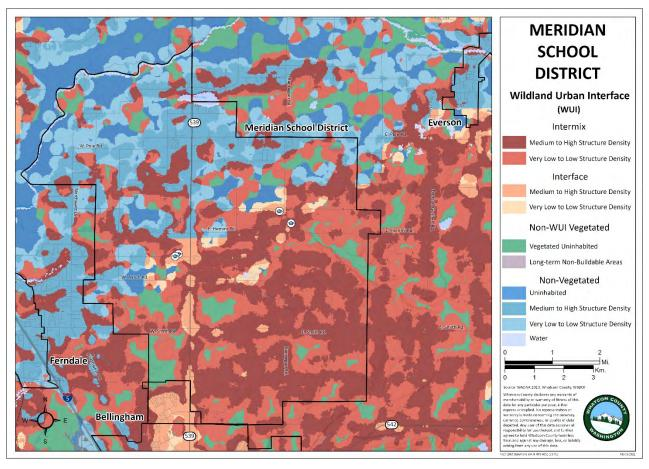


USGS Hazards from Future Activity of Mount Baker, WA (1995) data shows different volcanic flows. Case M flows originate as large avalanches of hydrothermally altered rock. Case 1 debris flows are non-cohesive flows related to melting of snow and ice, with a recurrence of 500 years. Case 2 debris flows are cohesive flows from small debris avalanches, with a recurrence of 100 years.



FEMA 2019 flood hazard data showing 100-year flooding, 500-year flooding, floodways, and flood zones. FEMA flood data includes both riverine and coastal flooding.

SECTION 3. JURISTICTION PROFILES AND MITIGATION STRATEGIES - MERIDIAN SCHOOL DISTRICT



Washington Department of Natural Resources (WA DNR) 2019 mapped data of Washington's Wildland Urban Interface (WUI). The WUI displays areas of WA where structures and wildland overlap with specific structure densities.



SECTION 3. JURISTICTION PROFILES AND MITIGATION STRATEGIES - MERIDIAN SCHOOL DISTRICT

Meridian School District Critical Facility List

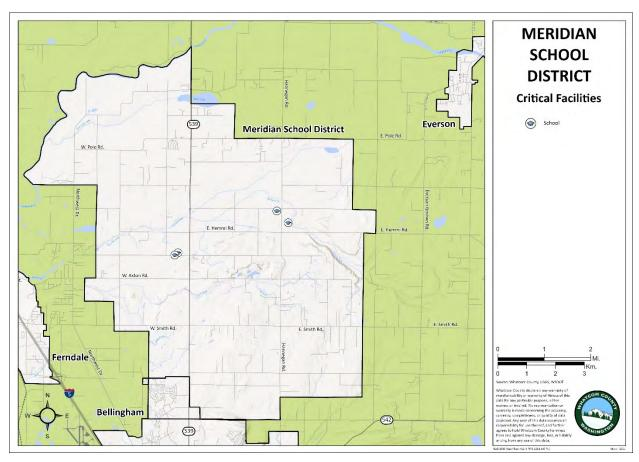
Facility Name	Facility Type	Signi- ficance	Location	Assessed Dollar Value	Notes
Middle School Gym	EF	3	861 Ten Mile Rd, Lynden, WA		
High School Gym	EF	3	194 W Laurel Rd, Bellingham, WA		
High School Performing Arts Center	EF	3	194 W Laurel Rd, Bellingham, WA		
Irene Reither Elementary	EF	3	954 East Hemmi Road, Everson, WA		
Meridian Middle School	EF	3	861 Ten Mile Rd, Lynden, WA		
Meridian High School	EF	3	194 W Laurel Rd, Bellingham, WA		School and Emergency Shelter
Meridian Parent Partnership	EF	3	240 West Laurel Road, Bellingham		School

Facility Type: EF = Essential Facility; HMF = Hazardous Materials Facility; HPL = High Potential Loss; LUS = Lifeline Utility System

Significance to community function: 1=Moderate; 2= High; 3 =Very High



SECTION 3. JURISTICTION PROFILES AND MITIGATION STRATEGIES – MERIDIAN SCHOOL DISTRICT



Map of critical facilities identified by the Meridian School District. Across Whatcom County, critical facilities fell into 15 categories. Unique categories developed for this plan update include mass shelter, assisted living, and recovery resources. Mass shelter includes facilities such as fairgrounds and community centers. Recovery resources are facilities that are required post-hazard event, for example public works and private construction companies. Not all judications identified or included critical facilities in each category.

SECTION 3. JURISTICTION PROFILES AND MITIGATION STRATEGIES – MERIDIAN SCHOOL DISTRICT

Critical Facility Rankings for the Meridian School District

The table below indicates whether each critical facility falls within known hazard zones for earthquake, liquefaction, landslide, tsunami, volcano, riverine flooding, coastal flooding and wildfire zones. A rank assessment in the last column indicates how the relative risk of community impact. This ranking considers the significance of the facility to the community and the number of hazard zones the facility is within. The frequency of each hazard is also considered, such that being in a low frequency hazard zone would receive a lower ranking than that same facility being in a high frequency hazard zone. Ranking is on a scale of 1 to 10, with 1 being the facility with the highest-ranking score, and 10 being a facility with the lowest ranking score in the jurisdiction.

Ranking value will be from 0.0 to 1.0, scaled to the highest ranking in the jurisdiction.

Significance: 1=moderate; 2=high; 3=very high, as assessed in the critical facilities list in the previous section

Zone: 0=facility not in hazard zone; 1 = facility in the hazard zone

Frequency (e.g. EQ_Freq, LQ_Freq) is the most difficult variable to which to assign a value. Frequency varies based upon the magnitude of a hazard event and varies from one place to another. It was not possible within the time constraints to assess frequency of hazard at each critical facility location. Instead, a qualitative assessment of the hazard frequency across the entire county was made, as shown in the chart below.

Description	Freq Value used	Hazards
	in formula	
Frequent, occurring on the	3	Riverine flooding (FL); Coastal flooding
order of decades		(COA)
Rare, occurring on the order of	2	Earthquake (EQ); Liquefaction (LQ);
centuries		Landslide (LS); Wildfire (WF)
Very rare, occurring on the	1	Tsunami (TSU); Volcano (VOL)
order of millennia		

Note: Severe storm, a very frequent hazard, was omitted because it is ubiquitous and because no hazard map of storm severity was available.

SECTION 3. JURISTICTION PROFILES AND MITIGATION STRATEGIES -MERIDIAN SCHOOL DISTRICT

Critical Facilities Ranking Table

Facility Name	Facility Type	Signi- ficance	EQ	70	ST	TSU	ЛОЛ	н	COA	WF	Rank Assessment
Middle School Gym	EF	3	1	1	0	0	0	0	0	1	1
High School Gym	EF	3	1	1	0	0	0	0	0	1	1
High School Performing Arts Center	EF	3	1	1	0	0	0	0	0	1	1
Irene Reither Elementary	EF	3	1	1	0	0	0	0	0	1	1
Meridian Middle School	EF	3	1	1	0	0	0	0	0	1	1
Meridian High School	EF	3	1	1	0	0	0	0	0	1	1
Meridian Parent Partnership	EF	3	1	1	0	0	0	0	0	1	1

Notes: EQ = Earthquake; LQ = Liquefaction; LS = Landslide; TSUN = Tsunami; VOL = Volcano; FL = Riverine Flooding; COA = Coastal Flooding; WF = Wildland Fire

SECTION 3. JURISTICTION PROFILES AND MITIGATION STRATEGIES -MERIDIAN SCHOOL DISTRICT

Areas and Assets Exposed, Per Hazard

	Meridian School District's Exposure to Natural Hazards					
			Asset County	Critical		
	Hazard Susceptibility	Area (sq.mi.)	Population	Parcels	Critical Facilities	Facilities Appraised Value (Million)
	Earthquake, Shaking	Intensity				
	MMI V	-	-	-	-	-
	MMI VI	83.5%	90.3%	85.6%	75%	\$19
	MMI VII	13.9%	9.6%	13.9%	25%	\$7
	MMI VIII - IX	-	-	-	-	-
	TOTAL	97.4%	99.9%	99.5%	100%	\$26
ards	Liquefaction					
Geological Hazards	Very Low to Low	43.7%	36.8%	51.4%	100%	\$25
gical	Low to Moderate	45.4%	53.6%	44.5%	-	-
golo	Moderate	-	-	-	-	-
ge	Moderate to High	3.7%	1.8%	0.8%	-	-
	High	0.01%	0.01%	1	-	-
	TOTAL	92.81%	92.21%	96.7%	100%	\$25
	Landslide					
	Landslide Low	-	-	-	-	-
	Landslide Moderate	-	-	-	-	-



Landslide High	-	-	-	-	-
Fan Low	0.04%	0.01%	0.03%	-	-
Fan Moderate	-	-	-	-	-
Fan High	-	-	-	-	-
Mine Hazard	-	-	-	-	-
TOTAL	0.04%	0.01%	0.03%	-	-
Volcanic Eruption					
Case 1 Debris Flows	-	-	-	-	-
Case 2 Debris Flows	-	-	-	-	-
Case M Flows	7.6%	1.9%	3.4%	-	-
Pyroclastic Flows, Lava Flows, and Ballistic Debris	-	-	-	-	-
Lateral Blast Hazard Zone	-	-	-	-	-
TOTAL	7.6%	1.9%	3.4%	-	-
Tsunami, Inundation	Zone				
Low to Moderate Inundation Potential	-	-	-	-	-
Moderate to High Inundation Potential	-	-	-	-	-
High Inundation Potential	-	-	-	-	-
TOTAL	-	-	-	-	-



	Flooding					
	100-year Flood	2.2%	16.2%	1.6%	-	-
ards	500-year Flood	-	-	-	-	-
I Haz	Floodway	3.8%	5.7%	-	-	-
Hydrological Hazards	Undetermined (Zone D)	-	-	-	-	-
Hyd						
	TOTAL	6%	21.9%	1.6%	-	-
	Wildfire Zones					
	Interface Very Low- Low Structure Density	1.5%	0.6%	1.7%	-	-
ological	Interface Medium- High Structure Density	3.9%	16.8%	4.8%	75%	\$21
Meteorological	Intermix Very Low- Low Structure Density	25.4%	14.7%	12.4%	-	-
	Intermix Medium- High Structure Density	33.9%	27.3%	44.3%	25%	\$4
	TOTAL	64.7%	59.4%	63.2%	100%	\$25

SECTION 3. JURISTICTION PROFILES AND MITIGATION STRATEGIES – MERIDIAN SCHOOL DISTRICT

Status of Meridian School District's 2016-2020 and Ongoing Hazard Mitigation Actions

This section describes the status of mitigation actions that were proposed in the 2016 Mitigation Plan and are now 1) currently being implemented and are ongoing, 2) are now completed, or 3) are now discontinued because they are no longer needed. The actions are organized by hazard and indicate the lead agency, funding source, and status.

Lead Agency	May be more than one lead agency indicating shared responsibility and coordination
Funding Source	Local; State; FEMA; Private; Other
Current Status	Action Discontinued / Action Completed / Action ongoing and expected completion date

Education and Outreach

EO-a Drills: Classroom, School, and District. Monthly emergency drills include earthquake, various evacuations, shelter-in-place, and lockdown. Goals 1, 2, and 5.

Lead Agency	Principals, District Office
Funding Source	Local
Current Status	Ongoing

EO-b. Preparedness handbooks. Goals 1, 4, and 5.

Lead Agency	Whatcom County Division of Emergency
	Management
Funding Source	County
Current Status	Ongoing

EO-c. Annual Correspondence. Ongoing communication with WCDEM to ensure procedures are appropriate and updated. Goal 1.

Lead Agency	WCDEM/ District
Funding Source	County / Local
Current Status	Ongoing

Drought/heat wave

No actions ongoing, discontinued, or completed for this hazard.

SECTION 3. JURISTICTION PROFILES AND MITIGATION STRATEGIES -MERIDIAN SCHOOL DISTRICT

Earthquake

EQ-a. Building Inspections/ trained staff for shut offs.

Lead Agency	Director of Maintenance	
Funding Source	Local	
Current Status	Ongoing	

EQ-b. Review and Update Emergency Preparedness Plan

Lead Agency	Supt or Designee
Funding Source	Local
Current Status	Ongoing

EQ-c. Increase Risk Awareness

Lead Agency	Supt or Designee
Funding Source	Local
Current Status	Ongoing

EQ-d. Damage Assessment Plan

Lead Agency	Designee
Funding Source	Local
Current Status	Ongoing

Extreme Temp

No actions ongoing, discontinued, or completed for this hazard.

Flooding

No actions ongoing, discontinued, or completed for this hazard.

Landslide/erosion

No actions ongoing, discontinued, or completed for this hazard.

Landslide Subsidence

SECTION 3. JURISTICTION PROFILES AND MITIGATION STRATEGIES – MERIDIAN SCHOOL DISTRICT

No actions ongoing, discontinued, or completed for this hazard.

Lightning

No actions ongoing, discontinued, or completed for this hazard.

Severe Storm

SS-a. Storm Preparedness Check list.

Lead Agency	Director of Maintenance	
Funding Source	Local	
Current Status	Ongoing	

SS-b. Post Storm checklists (debris and damage management).

Lead Agency	Director of Maintenance	
Funding Source	Local	
Current Status	Ongoing	

SS-c. Review and Update Emergency Preparedness Plan

Lead Agency	Supt or Designee
Funding Source	Local
Current Status	Ongoing

Severe Wind

No actions ongoing, discontinued, or completed for this hazard.

Tornadoes

No actions ongoing, discontinued, or completed for this hazard.

Tsunami

No actions ongoing, discontinued, or completed for this hazard.

Wildfire

No actions ongoing, discontinued, or completed for this hazard.

Winter storms/Freezes

SECTION 3. JURISTICTION PROFILES AND MITIGATION STRATEGIES - MERIDIAN SCHOOL DISTRICT

No actions ongoing, discontinued, or completed for this hazard.

Multiple Hazards

No actions ongoing, discontinued, or completed for this hazard.

SECTION 3. JURISTICTION PROFILES AND MITIGATION STRATEGIES - MERIDIAN SCHOOL DISTRICT

Meridian School District 2021-2025 Hazard Mitigation Strategy

Whatcom County Hazard Mitigation Goals

Whatcom County has identified five overarching hazard mitigation goals, which represent what a community seeks to achieve through mitigation actions.

- Goal 1. Protect Life, Property and Public Welfare
- Goal 2. Increase Public Awareness
- Goal 3. Preserve and Enhance Natural Systems
- Goal 4. Encourage Partnership for Implementation
- Goal 5. Ensure Continuity of Emergency Services

These countywide goals help guide any prioritization and implementation of mitigation actions, ensuring that the actions contribute to a community's vision for the future.

Meridian School District-Specific Hazard Mitigation Goals

Meridian School District does not add to these county-wide goals.

Mitigation Action Options

Appendix E of the Whatcom County Natural Hazard Mitigation Plan provides a list of mitigation options. Meridian School District considered mitigation options related to earthquakes and severe storms because these hazards have the potential to cause the greatest loss and damage. Not all mitigation options in Appendix E were relevant or a strong priority for Meridian School District. Some options have already been implemented or are ongoing in Meridian School District, as documented in the section above on the status of 2016-2020 and ongoing hazard mitigation actions.

Mitigation Action Prioritization

The mitigation actions in this section are new actions that Meridian School District has prioritized for the 2021-2025 planning period and beyond. Mitigation options were prioritized based upon review of the following two criteria: 1) The action's Overall Feasibility based on engineering, environmental, financial and political considerations, 2) The Criticality of the action, based upon a consideration of which actions had the greatest potential to protect life, property and public welfare. Meridian School District is working in cooperation with the County and other participating communities and special districts to develop a systematic methodology that would use multiple evaluation criteria to determine mitigation action prioritization. This new methodology will be used in future updates of this Plan.



SECTION 3. JURISTICTION PROFILES AND MITIGATION STRATEGIES - MERIDIAN SCHOOL DISTRICT

In the following Identified Mitigation Actions 2021-2025 table, each priority action is listed by hazard. Each action is followed by planning goals, lead agency, the priority evaluation, timeline, funding source and estimated cost, where such information is available. This information can be used by local decision makers in pursuing strategies for implementation.

1	Goals	Indicates the hazard mitigation planning goal or goals this action addresses; countywide and/or community-specific
2	Lead Agency	May be more than one lead agency indicating shared responsibility and coordination
3	Priority	H (High); M (Medium); L (Low)
4	Timeline	Short-Range (less than 2 years); Mid-Range (2-5 years); Long-Range (more than 5 years)
5	Funding Source	Local; State; FEMA; Private; Other
6	Estimated Cost	Actual; Estimated



SECTION 3. JURISTICTION PROFILES AND MITIGATION STRATEGIES

-MERIDIAN SCHOOL DISTRICT

Meridian School District Identified Mitigation Actions 2021-2025

MERIDIAN SCHOOL DISTRICT IDENTIFIED MITIGATION ACTIONS 2021-2025							
MITIGATION ACTIONS			(2) Lead	(3)	(4)	(5)	(6)
Hazard	Action Items	(1) Goals	Responsibility	Priority	Timeline	Funding Source	Estimated Cost
Education and Outreach		These are actions that inform and educate citizens, elected officials, and property owners about hazards and ways to mitigate them.					
Education and Awareness Actions	EO-a Ongoing Drills: Classroom, School, and District Monthly emergency drills include earthquake, various evacuations, shelter-in-place, and lockdown.	1,2,5	Principals, District office		0		
	EO-b. Ongoing Preparedness handbooks.	1,4,5	WCDEM		0		
	EO-c Ongoing Annual Correspondence Ongoing communication with WCDEM to ensure procedures are appropriate and updated.	1	WCDEM/ District		0		
Hazard Specific (Reference: Whatcom County Mitigation Ideas)	Actions comn a range of potential mitiga		ould consider to ide s for reducing risk to	•		isters <mark>.</mark>	

Priority:	Timeline:	Funding Source:	Estimated Cost:
H (High); M (Medium); L (Low)	Short-Range (less than 2 years); Mid-Range (2-5 years); Long-Range (more than 5 years); Ongoing	Local; State; FEMA; Private; Other	Actual; Estimated

SECTION 3. JURISTICTION PROFILES AND MITIGATION STRATEGIES -MERIDIAN SCHOOL DISTRICT

MERIDIAN SCHOOL DISTRICT IDENTIFIED MITIGATION ACTIONS 2021-2025 MITIGATION ACTIONS (5) (6) (1) (2) Lead (3) (4) **Funding Estimated** Responsibility **Priority Timeline** Goals Source Cost Hazard **Action Items** Dam/Levee There are no new actions considered/all actions **Failures** ongoing, discontinued, or completed (See: Flooding) Droughts/Heat There are no new actions considered/all actions Waves ongoing, discontinued, or completed EQ-a. Ongoing: Building Inspections/ trained Director of 1,5 staff for shut offs. Maintenance EQ-b. Ongoing: Review and Update Emergency Supt or 1, 5 0 Preparedness Plan **Earthquakes** Designee Supt or **EQ-c.** Ongoing: Increase Risk Awareness 2 0 Designee Supt or 0 EQ-d. Ongoing: Damage Assessment Plan 1, 5 Designee Extreme There are no new actions considered/all actions ongoing, discontinued, or completed **Temperatures** There are no new actions considered/all actions **Flooding**

Priority:	Timeline:	Funding Source:	Estimated Cost:
H (High); M (Medium); L (Low)	Short-Range (less than 2 years); Mid-Range (2-5 years); Long-Range (more than 5 years); Ongoing	Local; State; FEMA; Private; Other	Actual; Estimated

ongoing, discontinued, or completed

Tsunami

SECTION 3. JURISTICTION PROFILES AND MITIGATION STRATEGIES -MERIDIAN SCHOOL DISTRICT

MERIDIAN SCHOOL DISTRICT IDENTIFIED MITIGATION ACTIONS 2021-2025 MITIGATION ACTIONS (5) (6) (1) (2) Lead (3) (4) **Funding Estimated Priority** Goals Responsibility **Timeline** Cost Source Hazard **Action Items** Landslide/ There are no new actions considered/all actions ongoing, discontinued, or completed **Erosion** Land There are no new actions considered/all actions Subsidence ongoing, discontinued, or completed There are no new actions considered/all actions Lightning ongoing, discontinued, or completed Director of SS-a. Ongoing: Storm Preparedness Checklist. 1,5 0 Maintenance SS-b. Ongoing: Post Storm checklists (debris Director of **Severe Storms** 1,5 0 and damage management) Maintenance SS-c. Ongoing: Review and Update Emergency Supt or 1,5 0 Preparedness Plan Designee There are no new actions considered/all actions **Severe Wind** ongoing, discontinued, or completed There are no new actions considered/all actions **Tornadoes** ongoing, discontinued, or completed

Priority:	Timeline:	Funding Source:	Estimated Cost:
H (High); M (Medium); L (Low)	Short-Range (less than 2 years); Mid-Range (2-5 years); Long-Range (more than 5 years); Ongoing	Local; State; FEMA; Private; Other	Actual; Estimated

ongoing, discontinued, or completed

There are no new actions considered/all actions

SECTION 3. JURISTICTION PROFILES AND MITIGATION STRATEGIES -MERIDIAN SCHOOL DISTRICT

MERIDIAN SCHOOL DISTRICT IDENTIFIED MITIGATION ACTIONS 2021-2025 MITIGATION ACTIONS (5) (6) (1) (2) Lead (3) (4) **Funding Estimated** Responsibility **Priority** Goals Timeline Cost **Source** Hazard **Action Items** There are no new actions considered/all actions Wildfires ongoing, discontinued, or completed Winter Storms/ Freezes There are no new actions considered/all actions ongoing. (Severe Winter Weather) Multiple There are no new actions considered/all actions Hazards ongoing.

Priority:	Timeline:	Funding Source:	Estimated Cost:
H (High); M (Medium); L (Low)	Short-Range (less than 2 years); Mid-Range (2-5 years); Long-Range (more than 5 years); Ongoing	Local; State; FEMA; Private; Other	Actual; Estimated



SECTION 3. JURISTICTION PROFILES AND MITIGATION STRATEGIES -MERIDIAN SCHOOL DISTRICT

Meridian School District Annual Review and Progress for Hazard-Specific Mitigation Actions 2021-2025

Progress monitoring means tracking the implementation of the hazard specific mitigation actions over time. Each jurisdiction must identify how, when, and by whom action items will be monitored. The responsible agency assigned to each mitigation action is responsible for tracking and reporting on each of their actions.

Annual review and progress reporting includes the following:

Step One: Identify mitigation actions that your planning team has identified for the annual

review. The planning team has the option to address ALL action items, or only

those that should be acted on during each review cycle.

Step Two: Use the table below to track annual progress. For each action item selected for

annual review insert the appropriate letter that indicates the status of that

action item.

Step Three: Complete a progress report form as illustrated in Appendix G for each mitigation

action item selected for annual review

Step Four: Submit the completed form(s) to the Whatcom County DEM.



Meridian School District						
Hazard-Specific Action It	Hazard-Specific Action Items 2021-2025 – Annual Review and Progress Status (Choose One & Enter Letter): A. Completed; B. In Progress (on schedule); C. In Progress (delayed); D. Delayed Until Funding Available; E. Canceled					
	2021	2022	2023	2024	2025	Notes on yearly progress
Education and Outreach						
EO-a Ongoing: Drills Classroom, School, and District	В					
EO-b Ongoing: Preparedness handbooks	В					
EO-c Ongoing: Annual Correspondence	В					
Add New Action Items if Applicable						
DAM/LEVEE FAILURES						
Add New Action Items if Applicable	N/A					
DROUGHTS/HEAT WAVES						
Add New Action Items if Applicable	N/A					
EARTHQUAKES						
EQ-a. Ongoing: Building Inspections/ trained staff for shut offs.	В					
EQ-b Ongoing: Review and Update	В					
Emergency Preparedness Plan EQ-c Ongoing: Increase Risk Awareness	В					
EQ-d Ongoing: Damage assessment plan	В					
Add New Action Items if Applicable						
SEVERE STORMS						
SS-a. Ongoing: Storm Preparedness Check list	В					
SS-b. Ongoing: Post Storm checklists (debris and damage management)	В					
SS-c. Ongoing: Review and Update Emergency Preparedness Plan	В					
Add New Action Items if Applicable						



Meridian School District							
Hazard-Specific Action						eview and Progress	
Action Items	Status (Choose One & Enter Letter): A. Completed; B. In Progress (on schedule); C. In Progress (delayed); D. Delayed Until Funding Available; E. Canceled						
	2021	2022	2023	2024	2025	Notes on yearly progress	
LANDSLIDES/EROSION							
Add New Action Items if Applicable							
LAND SUBSIDENCE							
Add New Action Items if Applicable							
TORNADOES							
Add New Action Items if Applicable							
TCLINIARAL							
TSUNAMI Add New Action Items if Applicable							
у фринцип							
WILDFIRES							
Add New Action Items if Applicable							
EXTREME TEMPERATURES							
Add New Action Items if Applicable							
Add New Action Items if Applicable							
Add New Action Items if Applicable							
LIGHTNING							
Add New Action Items if Applicable							
SEVERE WIND							
Add New Action Items if Applicable							
MULTIPLE HAZARDS							
Add New Action Items if Applicable							
			<u> </u>				

SECTION 3. JURISTICTION PROFILES AND MITIGATION STRATEGIES -MERIDIAN SCHOOL DISTRICT

This Page Left Blank Intentionally.